Little Piece of Paradise County Road 139 Davis Creek, CA 96108

\$90,000 111± Acres Modoc County







### **SUMMARY**

**Address** 

County Road 139

City, State Zip

Davis Creek, CA 96108

County

Modoc County

Type

Farms, Ranches

Latitude / Longitude

41.907515 / -120.341759

Acreage

111

Price

\$90,000

### **Property Website**

https://www.landleader.com/property/little-piece-of-paradise-modoc-california/74518










#### **PROPERTY DESCRIPTION**

A little piece of paradise, 111 acres with amazing views of Warner Mountains and Goose Lake. Seasonal pond fed from snow melt off the mountain. There is a well with solar system for pumping water. Owner grew a few acres of hemp in 2023. Grazed some cows and just enjoyed the property. Great opportunity to purchase land in a beautiful setting.

#### Property Highlights:

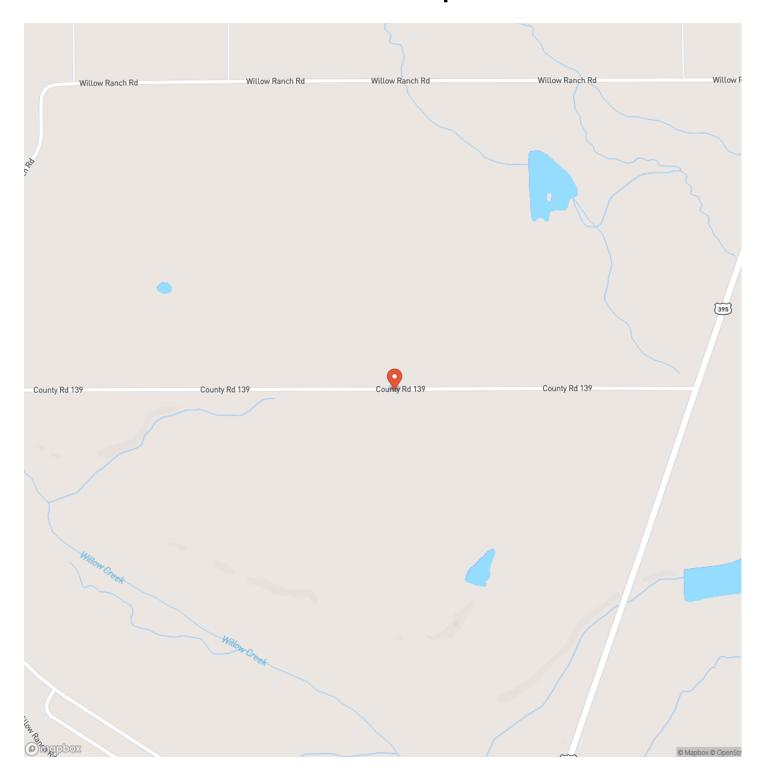
- Amazing views of Warner Mountains and Goose Lake.
- Spectacular sunsets and sunrises.
- Well with solar pump system
- Dry land farming possible.
- Seasonal stock pond.
- Fenced for livestock
- Great access.





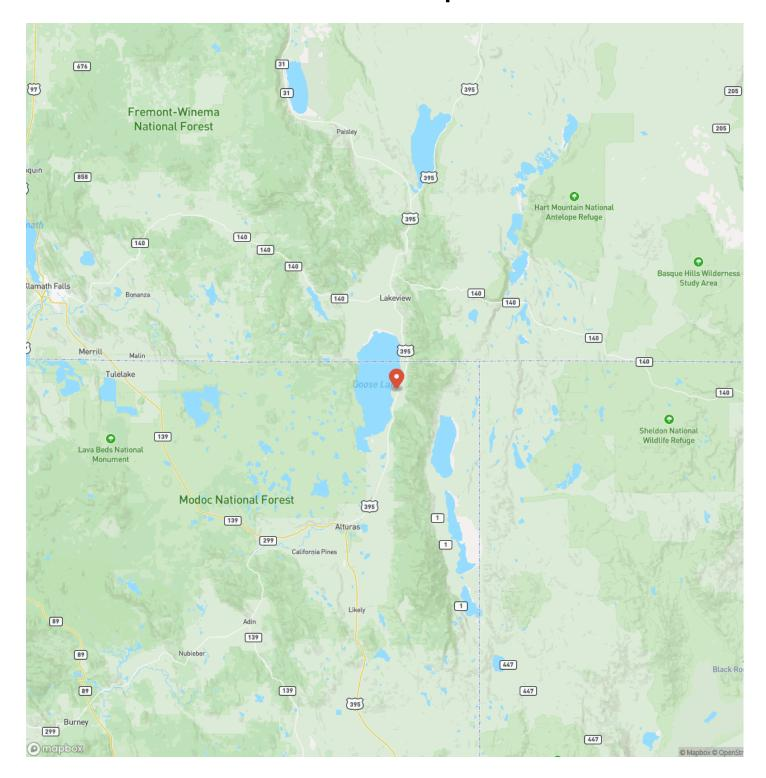


## **Locator Map**



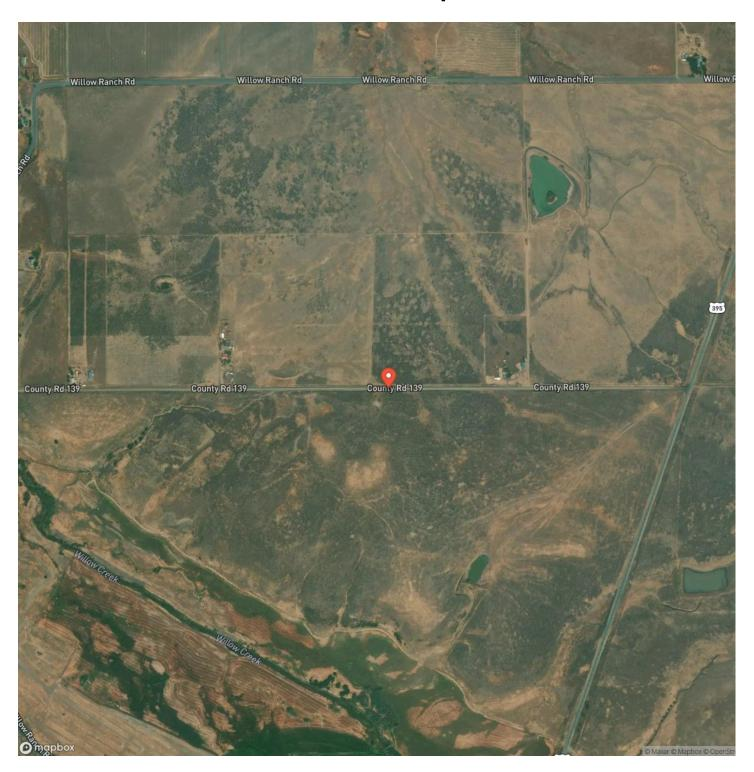


### **Locator Map**





# **Satellite Map**





# LISTING REPRESENTATIVE For more information contact:



### Representative

Donna Utterback

#### Mobile

(530) 336-6869

#### Email

fallriverproperties@frontiernet.net

#### Address

43603 HWY 299

### City / State / Zip

Fall River Mills, CA 96028

NOTES		



<u>NOTES</u>	



#### **DISCLAIMERS**

Information in this brochure is provided solely for information purposes and does not constitute an offer to sell or advertise real estate outside the states in which broker or agent licensed. The information presented has been obtained from sources deemed to be reliable, but is not guaranteed or warranted by the agent, broker, or the sellers of these properties. This offering is subject to errors, omissions, prior sale, price change, correction or withdrawal from the market without notice. All references to age, square footage, income, expenses, acreage, carrying capacity, and land classification, etc. are approximate. Prospective buyers are chargeable with and expected to conduct their own independent investigation of the information and the property and to rely only on those results. Sellers reserve the right to accept or reject any and all offers without liability to any buyer or cooperating broker.

Maps are provided for illustration purposes only, the accuracy is not warranted. Parcels on interactive maps are not adjusted to match aerial backgrounds. This information is for reference purposes only and is not a legal document. Data maps contain errors. The seller and seller's agent are making known to all potential buyers that there may be variations between the location of the existing fence lines and the legal description of the deeded property. Seller and seller's agent make no warranties with regard to the location of the fence lines in relationship to the deeded property lines, nor does the Seller make any warranties or representations with regard to the specific acreage contained within the fenced property lines. Seller is selling the property in an "as is" condition, which includes the location of the fences as they exist. Boundaries shown on the accompanying maps are approximate, based on county parcel data. The maps are not to scale. The accuracy of the maps is not guaranteed. Prospective buyers are encouraged to verify fence lines, deeded property lines and acreages using a licensed surveyor at their own expense.



California Outdoor Properties, Inc Serving California Vacaville, CA 95688 (707) 455-4444 californiaoutdoorproperties.com

