Gasconade Farm & Acres 27705 Spring Road Richland, MO 65556 **\$650,000** 111.330± Acres Pulaski County









### **SUMMARY**

**Address** 

27705 Spring Road

City, State Zip

Richland, MO 65556

County

Pulaski County

Турє

Farms, Hunting Land, Ranches, Riverfront

Latitude / Longitude

37.760774 / -92.40582

Acreage

111.330

Price


\$650,000

### **Property Website**

https://livingthedreamland.com/property/gasconade-farm-acres-pulaski-missouri/61874/









### **PROPERTY DESCRIPTION**

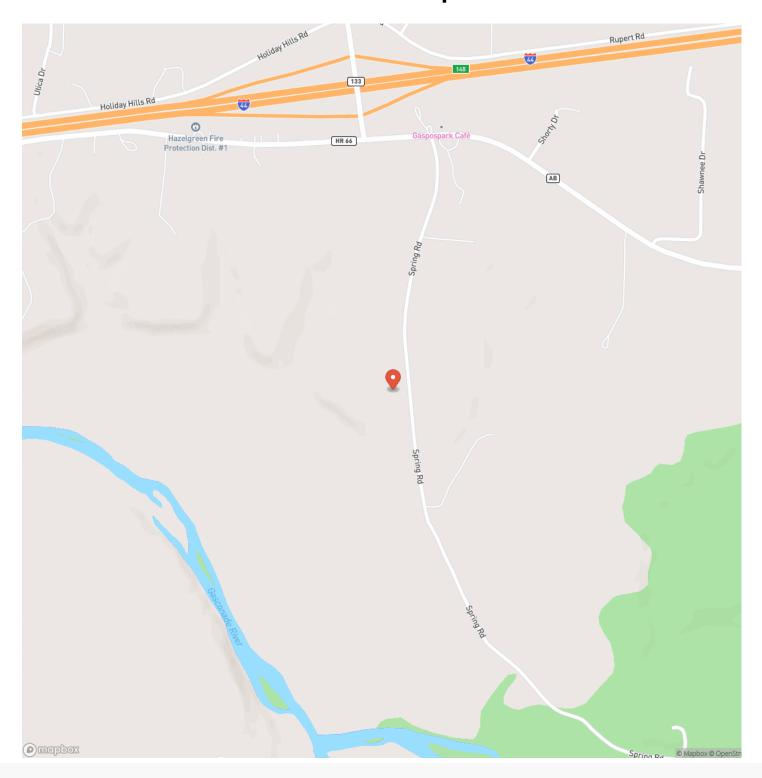
111 m/l acres located in Pulaski County on a recently paved road. The land has a lot of mature, highly marketable timber and tillable bottom ground that is currently being used for hay production. Approximately 1600 feet of Gasconade river frontage and your own great river access for floating and fishing. On the North end of the property is an old home site with a well electric and septic making for a great building site! Outstanding deer and turkey hunting and only minutes away from highway access.





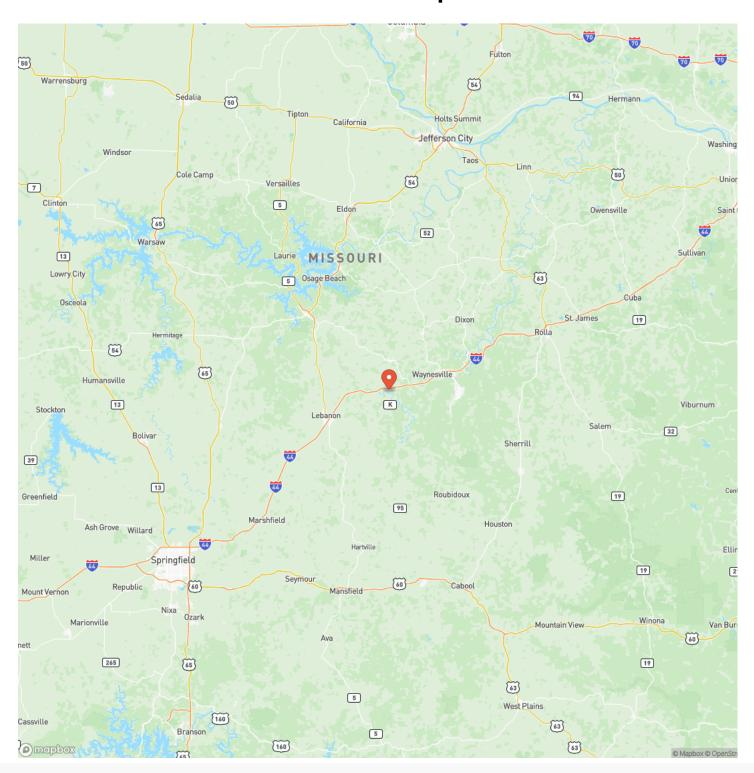


# **Locator Map**



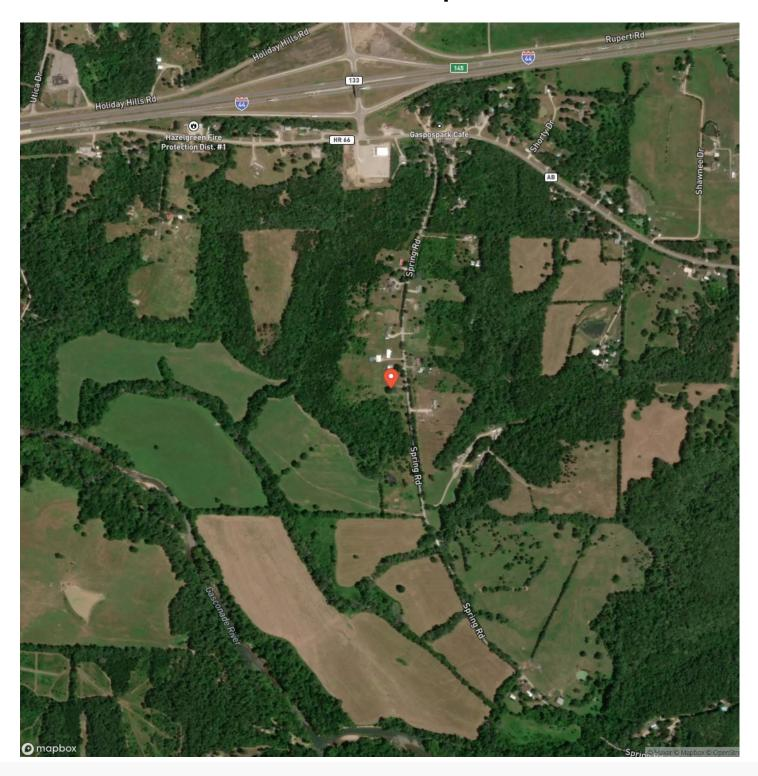


## **Locator Map**





# **Satellite Map**





# LISTING REPRESENTATIVE For more information contact:



Representative

Jeff Browning

Mobile

(417) 260-5176

Office

(855) 289-3478

**Email** 

jwbrowning92@gmail.com

**Address** 

26435 Sandbar Lane

City / State / Zip

Laquey, MO 65534

<u>NOTES</u>			



NOTES	
	—
	_
	_
	_
	_
	_
	_
	_
	—
	_
	_



#### **DISCLAIMERS**

Information in this brochure is provided solely for information purposes and does not constitute an offer to sell or advertise real estate outside the states in which broker or agent licensed. The information presented has been obtained from sources deemed to be reliable, but is not guaranteed or warranted by the agent, broker, or the sellers of these properties. This offering is subject to errors, omissions, prior sale, price change, correction or withdrawal from the market without notice. All references to age, square footage, income, expenses, acreage, carrying capacity, and land classification, etc. are approximate. Prospective buyers are chargeable with and expected to conduct their own independent investigation of the information and the property and to rely only on those results. Sellers reserve the right to accept or reject any and all offers without liability to any buyer or cooperating broker.

Maps are provided for illustration purposes only, the accuracy is not warranted. Parcels on interactive maps are not adjusted to match aerial backgrounds. This information is for reference purposes only and is not a legal document. Data maps contain errors. The seller and seller's agent are making known to all potential buyers that there may be variations between the location of the existing fence lines and the legal description of the deeded property. Seller and seller's agent make no warranties with regard to the location of the fence lines in relationship to the deeded property lines, nor does the Seller make any warranties or representations with regard to the specific acreage contained within the fenced property lines. Seller is selling the property in an "as is" condition, which includes the location of the fences as they exist. Boundaries shown on the accompanying maps are approximate, based on county parcel data. The maps are not to scale. The accuracy of the maps is not guaranteed. Prospective buyers are encouraged to verify fence lines, deeded property lines and acreages using a licensed surveyor at their own expense.



Living The Dream Outdoor Properties 6484 North Service Rd. Leasburg, MO 65535 (855) 289-3478 https://livingthedreamland.com/

