Exceptional Duck Hunting Grounds 0 Highway 730 Irrigon, OR 97844

\$690,000 39.750± Acres Morrow County









### **SUMMARY**

#### **Address**

0 Highway 730

### City, State Zip

Irrigon, OR 97844

### County

**Morrow County** 

#### Type

Recreational Land, Farms, Hunting Land

### Latitude / Longitude

45.895688 / -119.491412

### Taxes (Annually)

64

### **Acreage**

39.750

#### Price

\$690,000

### **Property Website**

https://www.landleader.com/property/exceptional-duck-hunting-grounds-morrow-oregon/60356









### **PROPERTY DESCRIPTION**

Discover a unique opportunity to own a productive and fertile farm with exceptional duck hunting grounds close to the Columbia River! This one-of-a-kind property spans nearly 40 acres and boasts year-round springs, open ponds teeming with waterfowl, and easy access to your own personal hunting blinds. Conveniently located off Hwy 730, opposite the Irrigon Wildlife Area, it currently serves as pasture with efficient irrigation and full water rights, allowing cattle to cover costs while you indulge in the abundant wildlife and pristine spring-fed ponds. The natural springs ensure unfrozen water flow throughout the year, sustaining a thriving wildlife habitat below. With R-2 zoning in place, residential development opportunities abound, making it ideal for creating your dream home or multiple homes amidst this scenic landscape. Imagine waking up to panoramic views of the Columbia River from a homesite perched on the plateau, or enjoying easy access to your private hunting blinds and tranquil ponds just steps away. Complete with perimeter and cross fencing, gated entry, established roads, and accessible power, this property offers the perfect blend of tranquility and convenience. Don't miss your chance to embrace the recreational lifestyle where living, working, and playing converge in one spectacular location!









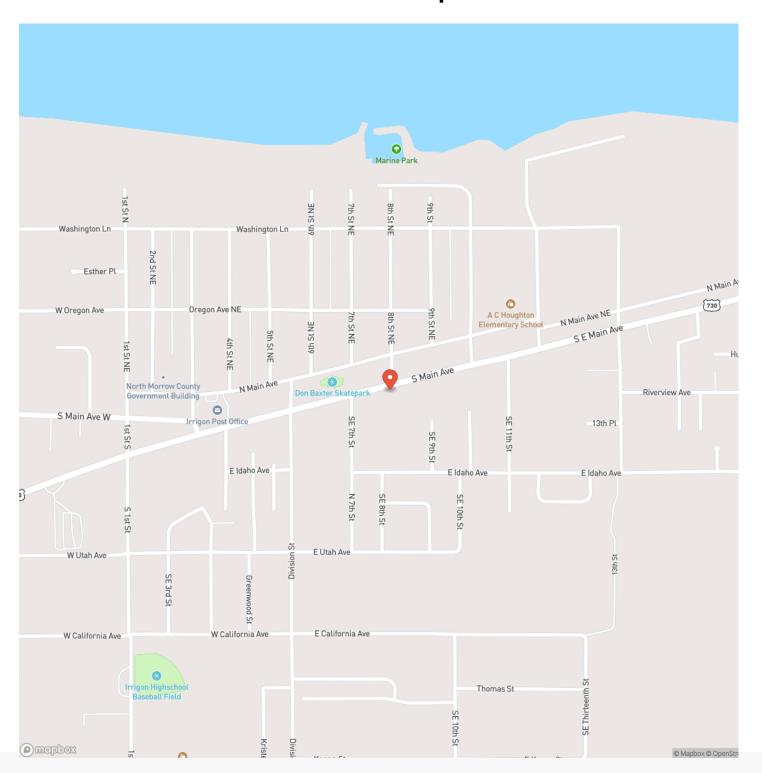






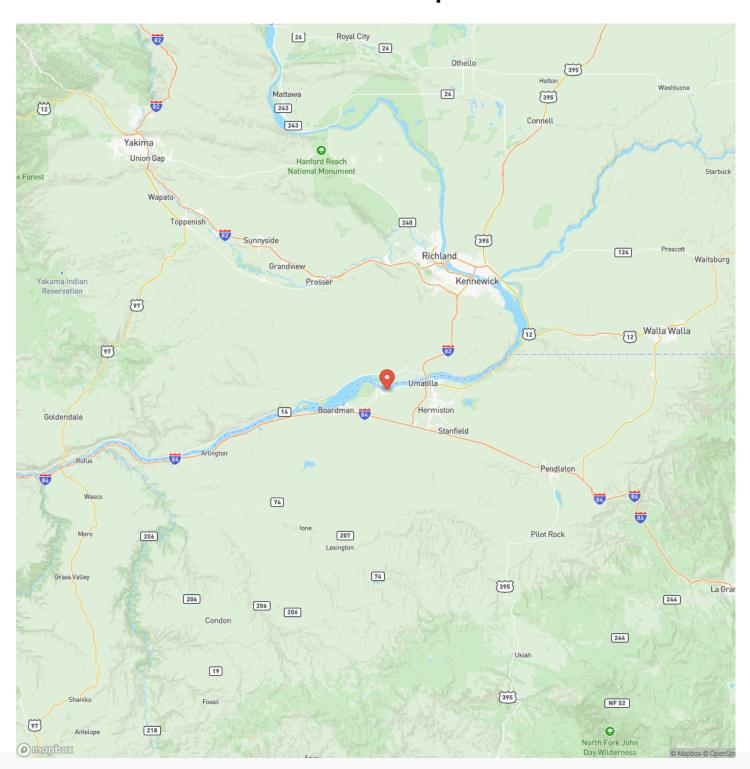


# **Locator Map**



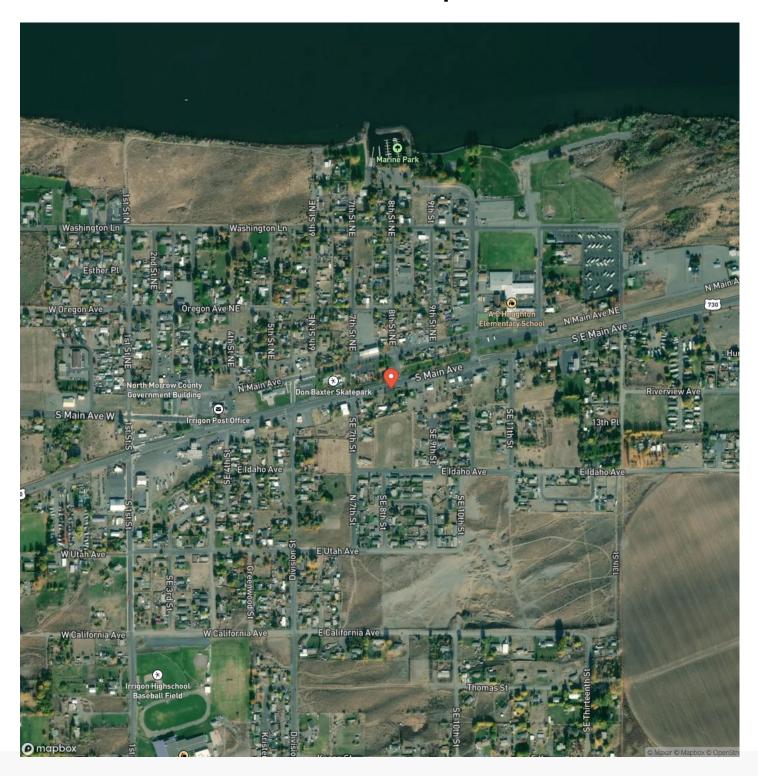


# **Locator Map**





# **Satellite Map**





# LISTING REPRESENTATIVE For more information contact:



NIOTEC

### Representative

David Smith

### Mobile

(509) 540-4708

### Office

(509) 540-4708

#### Email

david@landandwildlife.com

### Address

### City / State / Zip

, OR 97701

NOTES			



NOTES	



### **DISCLAIMERS**

Information in this brochure is provided solely for information purposes and does not constitute an offer to sell or advertise real estate outside the states in which broker or agent licensed. The information presented has been obtained from sources deemed to be reliable, but is not guaranteed or warranted by the agent, broker, or the sellers of these properties. This offering is subject to errors, omissions, prior sale, price change, correction or withdrawal from the market without notice. All references to age, square footage, income, expenses, acreage, carrying capacity, and land classification, etc. are approximate. Prospective buyers are chargeable with and expected to conduct their own independent investigation of the information and the property and to rely only on those results. Sellers reserve the right to accept or reject any and all offers without liability to any buyer or cooperating broker.

Maps are provided for illustration purposes only, the accuracy is not warranted. Parcels on interactive maps are not adjusted to match aerial backgrounds. This information is for reference purposes only and is not a legal document. Data maps contain errors. The seller and seller's agent are making known to all potential buyers that there may be variations between the location of the existing fence lines and the legal description of the deeded property. Seller and seller's agent make no warranties with regard to the location of the fence lines in relationship to the deeded property lines, nor does the Seller make any warranties or representations with regard to the specific acreage contained within the fenced property lines. Seller is selling the property in an "as is" condition, which includes the location of the fences as they exist. Boundaries shown on the accompanying maps are approximate, based on county parcel data. The maps are not to scale. The accuracy of the maps is not guaranteed. Prospective buyers are encouraged to verify fence lines, deeded property lines and acreages using a licensed surveyor at their own expense.



Land and Wildlife LLC
Serving Oregon, Washington, and Idaho
Medford, OR 97504
(866) 559-3478
https://www.landleader.com/brokerage/land-and-wildlife-llc

