3722 Route 14 South 3722 Route 14S Randolph, VT 05061

\$1,350,000 109± Acres Orange County





### 3722 Route 14 South Randolph, VT / Orange County

### **SUMMARY**

**Address** 

3722 Route 14S

City, State Zip

Randolph, VT 05061

County

**Orange County** 

Type

Undeveloped Land, Commercial, Business Opportunity

Latitude / Longitude

43.928207 / -72.590911

Taxes (Annually)

6814

**Acreage** 

109

Price

\$1,350,000

### **Property Website**

https://www.landleader.com/property/3722-route-14-south-orange-vermont/59991









# 3722 Route 14 South Randolph, VT / Orange County

### **PROPERTY DESCRIPTION**

Fantastic income opportunity! This 109+/- acre parcel has 7 subdivided lots and is run as a cabin and tiny home AirBnB community. Currently 4 park model cabins, 1 tiny home, 1 yurt and 2 camp platforms producing a gross of about \$156,000 per year (2024 estimate). Two undeveloped

lots, one with a 2- bedroom septic permit and the other with soils showing substantial additional capacity. If these and the yurt lot had single park models,

gross income may be well over \$200,000 per year. Over 4000' of excellent roads, driveways, water lines, ECFiber, and DSL lines. Community enjoys a

shared open recreation area, 0.5+/- acre pond, 22 acres of conserved land and lots of wooded uplands. Would be a great place for a retirement home on

the upper lot with long distance views while managing the AirBnB community. Installed septic sites have not been maxed out, so there is room for organic


growth on the existing systems. Currently owner managed and they are willing to teach new owners the ins and outs of the property. Up to date state and

town permits, fully surveyed, utility drawings, and the engineer who designed everything is sill working and available for expansion. Future owner may

take advantage of further subdivision. Future owner may also sell the lots independently. So much potential for expansion of cabins, campers, building lot

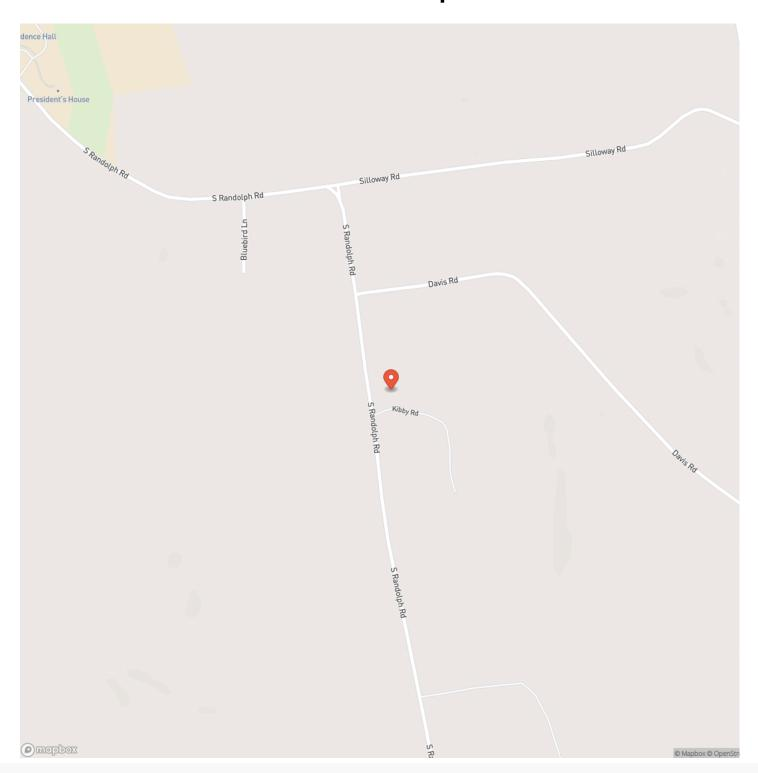
or excellent just as it is.





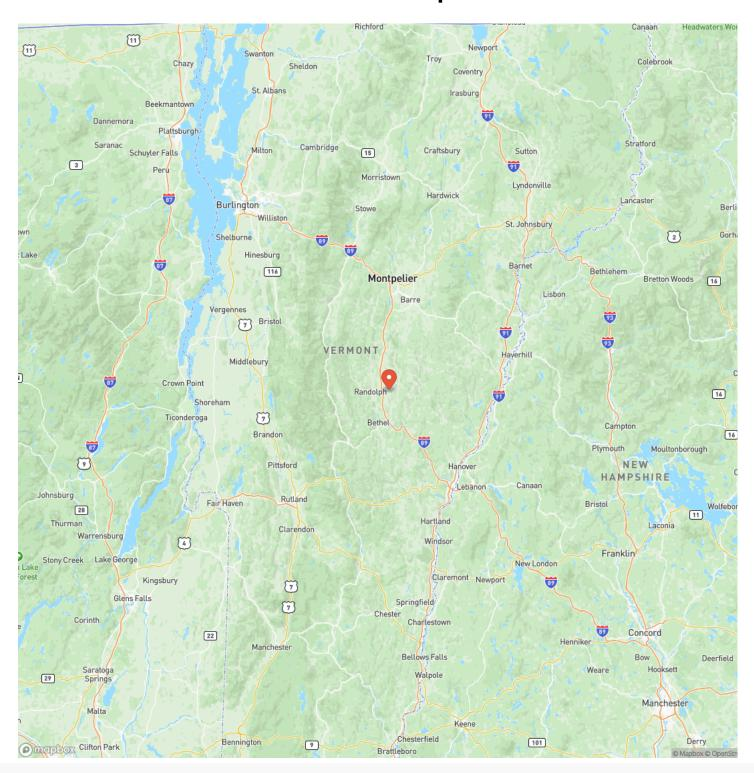


## **Locator Map**





## **Locator Map**





# **Satellite Map**





## 3722 Route 14 South Randolph, VT / Orange County

# LISTING REPRESENTATIVE For more information contact:



Representative

Curtis Trousdale

Mobile

(802) 233-5589

**Email** 

curtis@preferredpropertiesvt.com

**Address** 

149 Knight Lane

**City / State / Zip** Williston, VT 05495

<u>NOTES</u>			



<u>NOTES</u>		



#### **DISCLAIMERS**

Information in this brochure is provided solely for information purposes and does not constitute an offer to sell or advertise real estate outside the states in which broker or agent licensed. The information presented has been obtained from sources deemed to be reliable, but is not guaranteed or warranted by the agent, broker, or the sellers of these properties. This offering is subject to errors, omissions, prior sale, price change, correction or withdrawal from the market without notice. All references to age, square footage, income, expenses, acreage, carrying capacity, and land classification, etc. are approximate. Prospective buyers are chargeable with and expected to conduct their own independent investigation of the information and the property and to rely only on those results. Sellers reserve the right to accept or reject any and all offers without liability to any buyer or cooperating broker.

Maps are provided for illustration purposes only, the accuracy is not warranted. Parcels on interactive maps are not adjusted to match aerial backgrounds. This information is for reference purposes only and is not a legal document. Data maps contain errors. The seller and seller's agent are making known to all potential buyers that there may be variations between the location of the existing fence lines and the legal description of the deeded property. Seller and seller's agent make no warranties with regard to the location of the fence lines in relationship to the deeded property lines, nor does the Seller make any warranties or representations with regard to the specific acreage contained within the fenced property lines. Seller is selling the property in an "as is" condition, which includes the location of the fences as they exist. Boundaries shown on the accompanying maps are approximate, based on county parcel data. The maps are not to scale. The accuracy of the maps is not guaranteed. Prospective buyers are encouraged to verify fence lines, deeded property lines and acreages using a licensed surveyor at their own expense.



Preferred Properties 149 Knight Lane Williston, VT 05495 (800) 557-8186 preferredpropertiesvt.com/

