Belle's Mini Homestead on 10 33609 Highway 28 Belle, MO 63014 \$159,900 10± Acres Maries County



Living the Dream Outdoor Properties

Belle's Mini Homestead on 10 Belle, MO / Maries County

SUMMARY

Address 33609 Highway 28

City, State Zip Belle, MO 63014

County Maries County

Туре

Farms, Hunting Land, Recreational Land, Residential Property

Latitude / Longitude 38.238834 / -91.720454

Taxes (Annually) 1574

Dwelling Square Feet 1531

Bedrooms / Bathrooms 3 / 2

Acreage

Price \$159,900

Property Website

https://livingthedreamland.com/property/belle-s-mini-homesteadon-10-maries-missouri/59727/







MORE INFO ONLINE:

PROPERTY DESCRIPTION

Discover a charming 10-acre farm nestled in the heart of Maries County, Missouri, perfectly situated between the Gasconade and Bourbeuse Rivers. This picturesque property features two delightful homes, each offering three bedrooms and two bathrooms, providing ample space and comfort for family and guests alike. The second home is ideal for use as a guest house, rental property, or additional living quarters for extended family. The surrounding landscape offers lush fields, mature trees, and open spaces, perfect for farming, gardening, or simply enjoying the tranquility of rural living. With its prime location between two renowned rivers it provides excellent fishing opportunities, adding to its appeal for outdoor enthusiasts. This Maries County farm is an idyllic retreat, offering a serene country lifestyle, versatile living arrangements, and the natural beauty of the Missouri countryside.



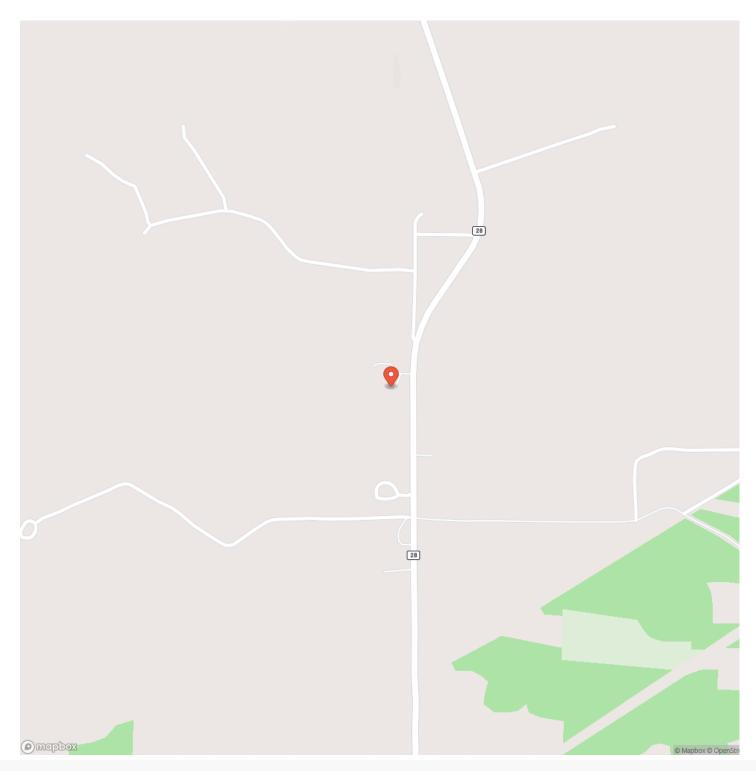
Belle's Mini Homestead on 10 Belle, MO / Maries County





MORE INFO ONLINE:

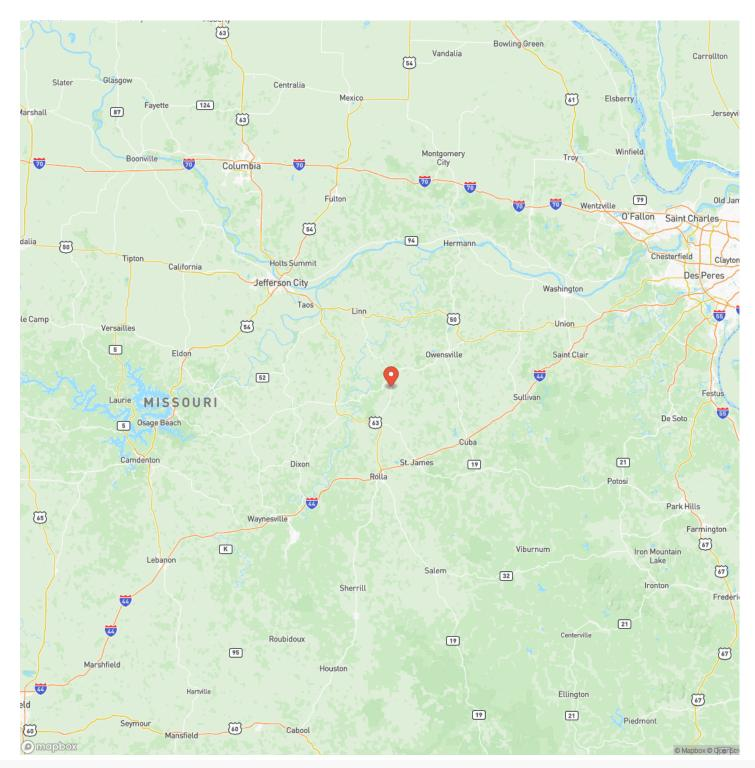
Locator Map





MORE INFO ONLINE:


Locator Map







Satellite Map





MORE INFO ONLINE:

LISTING REPRESENTATIVE For more information contact:



<u>NOTES</u>

Representative

D.W. Hindman

Mobile (314) 486-3500

Office (855) 289-3478

Email dwlivingthedream@gmail.com

Address 515 S Franklin

City / State / Zip Cuba, MO 63005



MORE INFO ONLINE:

NOTES	



DISCLAIMERS

Information in this brochure is provided solely for information purposes and does not constitute an offer to sell or advertise real estate outside the states in which broker or agent licensed. The information presented has been obtained from sources deemed to be reliable, but is not guaranteed or warranted by the agent, broker, or the sellers of these properties. This offering is subject to errors, omissions, prior sale, price change, correction or withdrawal from the market without notice. All references to age, square footage, income, expenses, acreage, carrying capacity, and land classification, etc. are approximate. Prospective buyers are chargeable with and expected to conduct their own independent investigation of the information and the property and to rely only on those results. Sellers reserve the right to accept or reject any and all offers without liability to any buyer or cooperating broker.

Maps are provided for illustration purposes only, the accuracy is not warranted. Parcels on interactive maps are not adjusted to match aerial backgrounds. This information is for reference purposes only and is not a legal document. Data maps contain errors. The seller and seller's agent are making known to all potential buyers that there may be variations between the location of the existing fence lines and the legal description of the deeded property. Seller and seller's agent make no warranties with regard to the location of the fence lines in relationship to the deeded property lines, nor does the Seller make any warranties or representations with regard to the specific acreage contained within the fenced property lines. Seller is selling the property in an "as is" condition, which includes the location of the fences as they exist. Boundaries shown on the accompanying maps are approximate, based on county parcel data. The maps are not to scale. The accuracy of the maps is not guaranteed. Prospective buyers are encouraged to verify fence lines, deeded property lines and acreages using a licensed surveyor at their own expense.



Living The Dream Outdoor Properties 6484 North Service Rd. Leasburg, MO 65535 (855) 289-3478 https://livingthedreamland.com/



MORE INFO ONLINE: