Wildcat on the White 294 Wheatstone Rd. Cotter, AR 72626 \$2,499,900 23.230± Acres Baxter County









# Wildcat on the White Cotter, AR / Baxter County

## **SUMMARY**

#### **Address**

294 Wheatstone Rd.

## City, State Zip

Cotter, AR 72626

#### County

**Baxter County** 

#### **Type**

Recreational Land, Riverfront, Single Family, Business Opportunity

## Latitude / Longitude

36.310103 / -92.563132

## Taxes (Annually)

5496

## **Dwelling Square Feet**

1025

## **Bedrooms / Bathrooms**

2/2

## Acreage

23.230

#### Price

\$2,499,900

## **Property Website**

https://livingthedreamland.com/property/wildcat-on-the-white-baxter-arkansas/59174/









# Wildcat on the White Cotter, AR / Baxter County

#### **PROPERTY DESCRIPTION**

This property is the last chunk of large virgin land combined with 400 feet of river frontage property available this far upriver, and it's location puts it above the common flooding areas of the past. The convience of it being on the Baxter County side means a short drive to the grocery stores, restaurants and the hospital.

Discover a picturesque slice of paradise nestled along the White River, renowned for its exceptional trout fishing. Situated at the second largest shoal on the river and only accessible by boat, this property spans 23 acres of natural beauty, offering unparalleled opportunities for outdoor enthusiasts and investors alike.

There is also a very nicely maintained home, currently a sought-after Airbnb destination with plenty of bookings through next March. Boasting 2 bedrooms and 2 bathrooms, this cozy retreat provides comfort and charm, with stunning river views just steps away. Additionally, there's a second home on the property awaiting your personal touch and some renovations. With two wells and two septic systems already in place, the potential for expanding and customizing your living arrangements is vast. This beautiful parcel of land faces a beautiful sheer bluff directly across the river where they can enjoy watching the eagle and osprey nests and minks running along the riverbank.

Income-generating hay fields add to the property's allure, providing a practical benefit while preserving its rural appeal. Perfectly positioned a mere 10 miles below the dam, the location ensures prime fishing conditions year-round. Imagine waking up to the soothing sounds of the river, casting your line into waters teeming with trout, or launching your boat from the nearby ramp for a day of exploration. Whether you're a fishing enthusiast, nature lover, or seeking a profitable investment, this riverfront oasis promises an idyllic lifestyle with endless recreational possibilities.

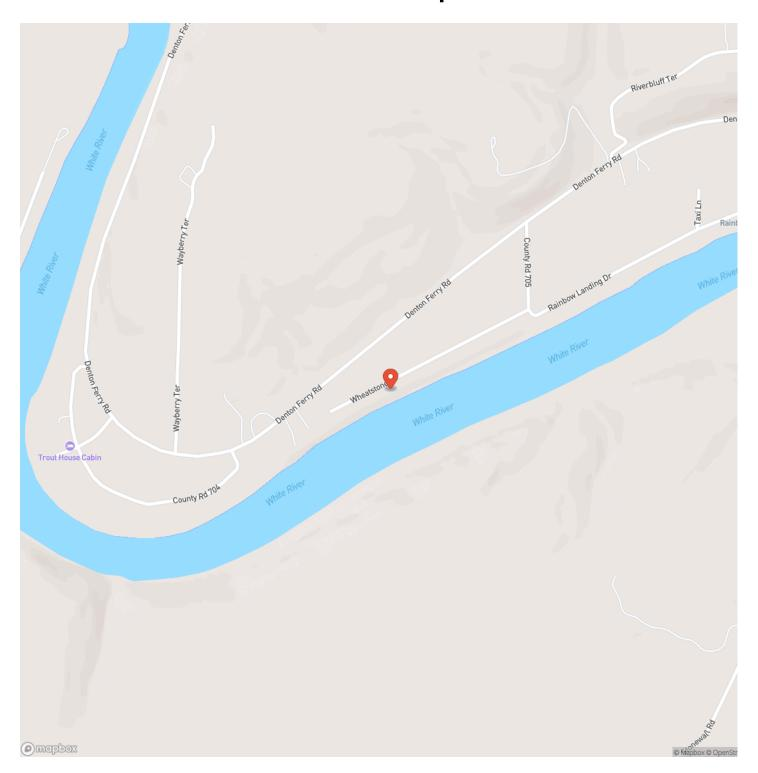


## Wildcat on the White Cotter, AR / Baxter County



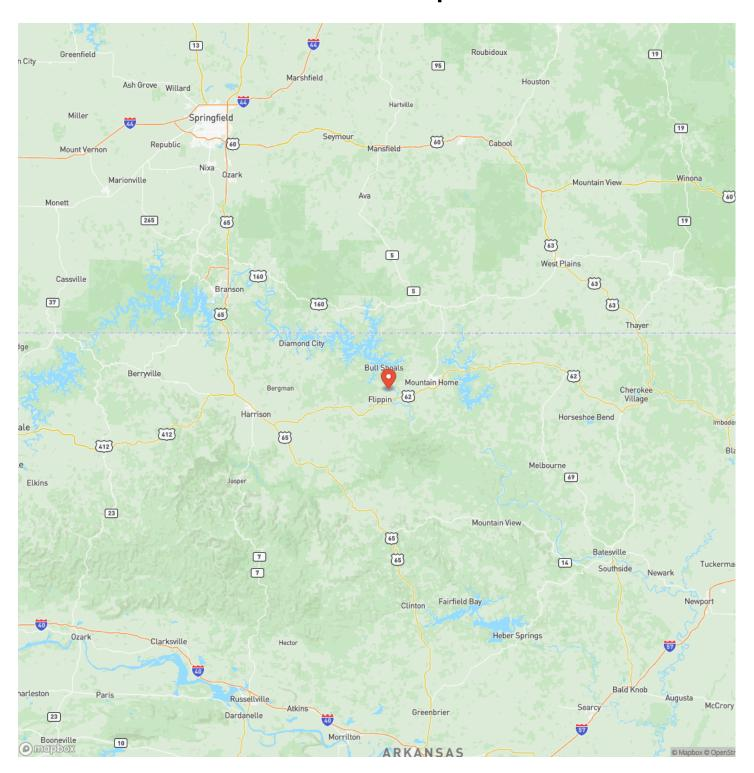


# **Locator Map**






# **Locator Map**





# **Satellite Map**





## Wildcat on the White Cotter, AR / Baxter County

# LISTING REPRESENTATIVE For more information contact:



## Representative

D.W. Hindman

## Mobile

(314) 486-3500

#### Office

(855) 289-3478

## Email

dwlivingthedream@gmail.com

## Address

515 S Franklin

## City / State / Zip

Cuba, MO 63005

NOTES		
		_



<u>IOTES</u>	



## **DISCLAIMERS**

Information in this brochure is provided solely for information purposes and does not constitute an offer to sell or advertise real estate outside the states in which broker or agent licensed. The information presented has been obtained from sources deemed to be reliable, but is not guaranteed or warranted by the agent, broker, or the sellers of these properties. This offering is subject to errors, omissions, prior sale, price change, correction or withdrawal from the market without notice. All references to age, square footage, income, expenses, acreage, carrying capacity, and land classification, etc. are approximate. Prospective buyers are chargeable with and expected to conduct their own independent investigation of the information and the property and to rely only on those results. Sellers reserve the right to accept or reject any and all offers without liability to any buyer or cooperating broker.

Maps are provided for illustration purposes only, the accuracy is not warranted. Parcels on interactive maps are not adjusted to match aerial backgrounds. This information is for reference purposes only and is not a legal document. Data maps contain errors. The seller and seller's agent are making known to all potential buyers that there may be variations between the location of the existing fence lines and the legal description of the deeded property. Seller and seller's agent make no warranties with regard to the location of the fence lines in relationship to the deeded property lines, nor does the Seller make any warranties or representations with regard to the specific acreage contained within the fenced property lines. Seller is selling the property in an "as is" condition, which includes the location of the fences as they exist. Boundaries shown on the accompanying maps are approximate, based on county parcel data. The maps are not to scale. The accuracy of the maps is not guaranteed. Prospective buyers are encouraged to verify fence lines, deeded property lines and acreages using a licensed surveyor at their own expense.



**MORE INFO ONLINE:** 

Living The Dream Outdoor Properties 6484 North Service Rd. Leasburg, MO 65535 (855) 289-3478 https://livingthedreamland.com/

