Finley Mountain 50 4331 Highway AA Piedmont, MO 63957

\$147,500 50± Acres Wayne County





SUMMARY

Address 4331 Highway AA

City, State Zip Piedmont, MO 63957

County Wayne County

Type Hunting Land, Lot

Latitude / Longitude 37.119 / -90.7346

Taxes (Annually) 58

Acreage

50

Price \$147,500

Property Website

https://livingthedreamland.com/property/finley-mountain-50-wayne-missouri/57552/



D non D non







PROPERTY DESCRIPTION

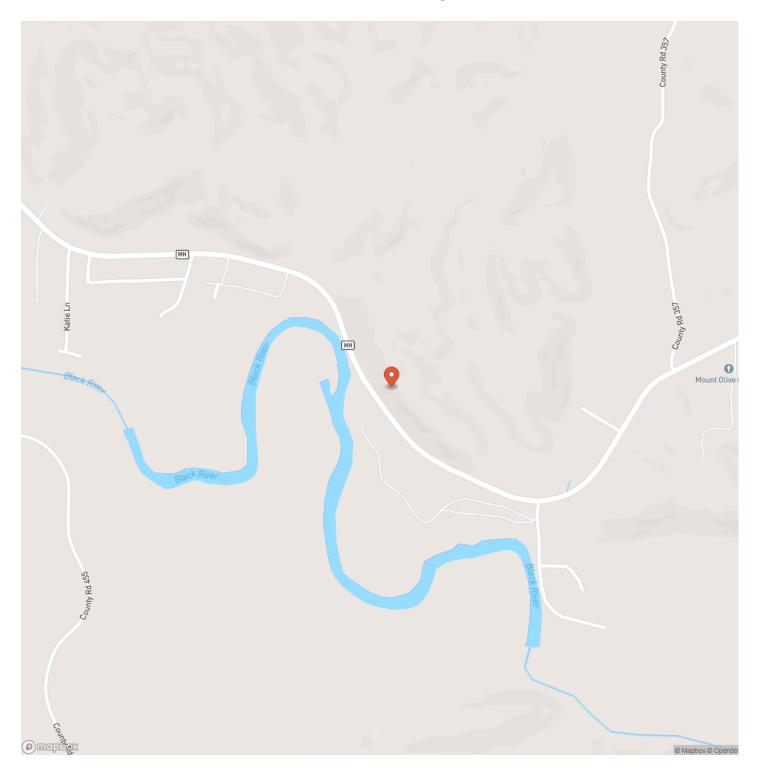
Discover 50 acres of pristine wilderness, just minutes from Clearwater Lake and the scenic Black River. Perfect for fishing, kayaking, and tubing adventures on the river. Approximately half of this property features mature timber, complemented by two food plots, creating a haven for abundant wildlife. Experience endless hunting opportunities with Whitetail deer, turkeys, and hogs. Located near the St. Francis River and the beautiful Sam A. Baker State Park, this property is a paradise for nature enthusiasts and outdoor adventurers.







Locator Map

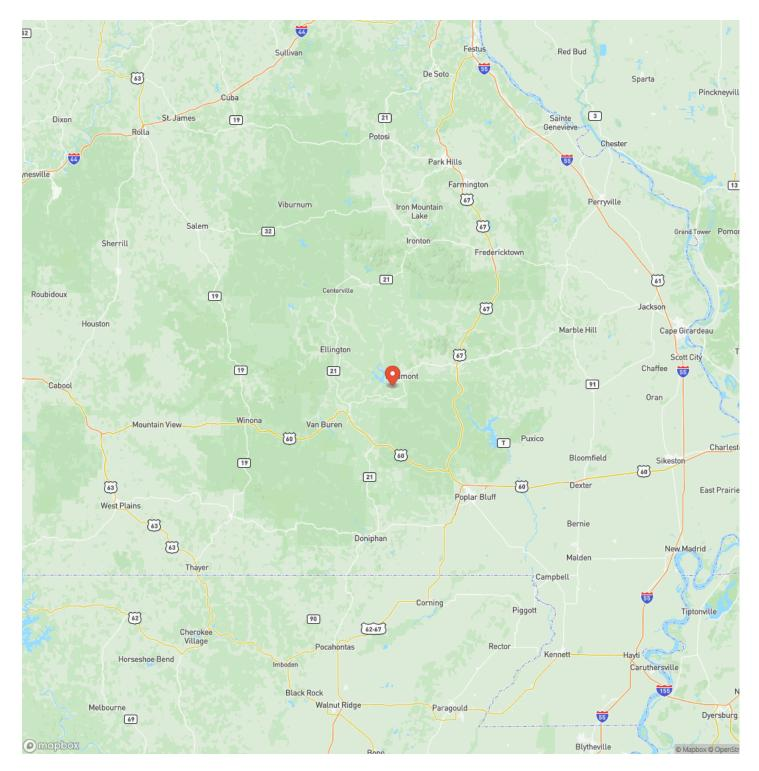




MORE INFO ONLINE:

https://livingthedreamland.com/

Locator Map






MORE INFO ONLINE:

https://livingthedreamland.com/

Satellite Map





MORE INFO ONLINE:

https://livingthedreamland.com/

LISTING REPRESENTATIVE For more information contact:



Representative

Lance Cureton

Mobile (573) 561-4400

Email lance@livingthedreamland.com

Address 6485 N Service Road

City / State / Zip Leasburg, MO 65535

<u>NOTES</u>





DISCLAIMERS

Information in this brochure is provided solely for information purposes and does not constitute an offer to sell or advertise real estate outside the states in which broker or agent licensed. The information presented has been obtained from sources deemed to be reliable, but is not guaranteed or warranted by the agent, broker, or the sellers of these properties. This offering is subject to errors, omissions, prior sale, price change, correction or withdrawal from the market without notice. All references to age, square footage, income, expenses, acreage, carrying capacity, and land classification, etc. are approximate. Prospective buyers are chargeable with and expected to conduct their own independent investigation of the information and the property and to rely only on those results. Sellers reserve the right to accept or reject any and all offers without liability to any buyer or cooperating broker.

Maps are provided for illustration purposes only, the accuracy is not warranted. Parcels on interactive maps are not adjusted to match aerial backgrounds. This information is for reference purposes only and is not a legal document. Data maps contain errors. The seller and seller's agent are making known to all potential buyers that there may be variations between the location of the existing fence lines and the legal description of the deeded property. Seller and seller's agent make no warranties with regard to the location of the fence lines in relationship to the deeded property lines, nor does the Seller make any warranties or representations with regard to the specific acreage contained within the fenced property lines. Seller is selling the property in an "as is" condition, which includes the location of the fences as they exist. Boundaries shown on the accompanying maps are approximate, based on county parcel data. The maps are not to scale. The accuracy of the maps is not guaranteed. Prospective buyers are encouraged to verify fence lines, deeded property lines and acreages using a licensed surveyor at their own expense.



Living The Dream Outdoor Properties 6484 North Service Rd. Leasburg, MO 65535 (855) 289-3478 https://livingthedreamland.com/

