Kipp's Landing Meas Road New Albany, PA 18833

\$93,900 17.090± Acres Bradford County









Kipp's Landing New Albany, PA / Bradford County

SUMMARY

Address

Meas Road

City, State Zip

New Albany, PA 18833

County

Bradford County

Type

Recreational Land, Undeveloped Land, Timberland, Lot, Horse Property

Latitude / Longitude

41.6293 / -76.4313

Taxes (Annually)

1064

Acreage

17.090

Price


\$93,900

Property Website

https://www.landleader.com/property/kipp-s-landing-bradford-pennsylvania/57181









Kipp's Landing New Albany, PA / Bradford County

PROPERTY DESCRIPTION

This 17.09 surveyed acre property is completely wooded and would be the perfect place to get away from it all! Following the existing driveway from Meas Rd (a 50' wide deeded right of way), the property begins about 260' from the road (two red ribbons indicate where it starts). There is also approximately 575' of road frontage along State Route 220 which would suffice for walk in access.

This picturesque land would be the ideal place to hunt, hike, bike, ride ATV's or simply relax. With tons of public land nearby and the Towanda Creek just across the valley (an excellent trout stream) the opportunities for the sportsman are endless! Plenty of deer, turkeys, bear and small game call this area home. The topography ranges from steep near SR 220 to rolling and flat on top.

A recently performed perk test would allow for a conventional septic system and electric is available at the road, so this would be a great place to build your cabin or dream home.

The forest consists of red oak, white oak, chestnut oak, hemlock and white pine. With some tree removal, the property would have an incredible view down the valley. Conveniently located about 15 minutes south of Towanda PA, it's a rare find in a breathtaking area!

Oil, gas and mineral rights have been previously reserved, but all other rights will transfer!

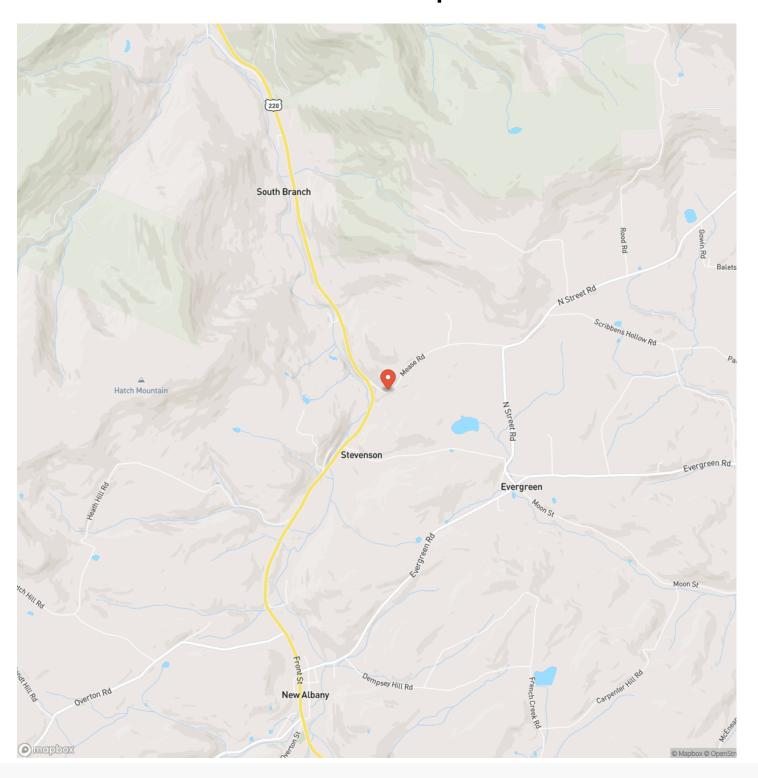


MORE INFO ONLINE:





Locator Map

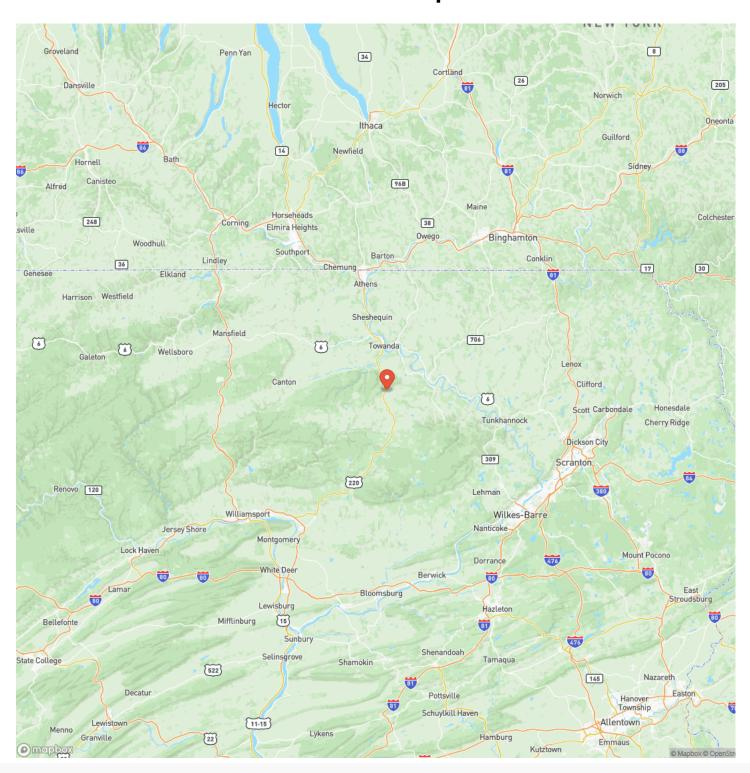




MORE INFO ONLINE:

TimberlandRealty.net

Locator Map






MORE INFO ONLINE:

TimberlandRealty.net

Satellite Map





MORE INFO ONLINE:

TimberlandRealty.net

Kipp's Landing New Albany, PA / Bradford County

LISTING REPRESENTATIVE For more information contact:



Representative

David Anderson

Mobile

(585) 808-5696

Email

danderson@timberlandrealty.net

Address

5530 Morgan Hollow Road

City / State / Zip

Scio, NY 14880

<u>NOTES</u>		



<u>NOTES</u>



DISCLAIMERS

Information in this brochure is provided solely for information purposes and does not constitute an offer to sell or advertise real estate outside the states in which broker or agent licensed. The information presented has been obtained from sources deemed to be reliable, but is not guaranteed or warranted by the agent, broker, or the sellers of these properties. This offering is subject to errors, omissions, prior sale, price change, correction or withdrawal from the market without notice. All references to age, square footage, income, expenses, acreage, carrying capacity, and land classification, etc. are approximate. Prospective buyers are chargeable with and expected to conduct their own independent investigation of the information and the property and to rely only on those results. Sellers reserve the right to accept or reject any and all offers without liability to any buyer or cooperating broker.

Maps are provided for illustration purposes only, the accuracy is not warranted. Parcels on interactive maps are not adjusted to match aerial backgrounds. This information is for reference purposes only and is not a legal document. Data maps contain errors. The seller and seller's agent are making known to all potential buyers that there may be variations between the location of the existing fence lines and the legal description of the deeded property. Seller and seller's agent make no warranties with regard to the location of the fence lines in relationship to the deeded property lines, nor does the Seller make any warranties or representations with regard to the specific acreage contained within the fenced property lines. Seller is selling the property in an "as is" condition, which includes the location of the fences as they exist. Boundaries shown on the accompanying maps are approximate, based on county parcel data. The maps are not to scale. The accuracy of the maps is not guaranteed. Prospective buyers are encouraged to verify fence lines, deeded property lines and acreages using a licensed surveyor at their own expense.



MORE INFO ONLINE:

Timberland Realty 1890 E Main St Falconer, NY 14733 (716) 962-9935 TimberlandRealty.net

