
2715 Savage Creek Rd 2715 Savage Creek Rd Grants Pass, OR 97527 \$187,000 26.720± Acres Josephine County





MORE INFO ONLINE:

https://www.landleader.com/brokerag and-wildlife-llc

1

2715 Savage Creek Rd Grants Pass, OR / Josephine County

SUMMARY

Address 2715 Savage Creek Rd

City, State Zip Grants Pass, OR 97527

County Josephine County

Type Undeveloped Land

Latitude / Longitude 42.385632 / -123.23177

Acreage

26.720

Price \$187,000

Property Website

https://www.landleader.com/property/2715-savage-creek-rd-josephine-oregon/56890





MORE INFO ONLINE:

PROPERTY DESCRIPTION

Discover your dream homesite on this picturesque 26.72-acre property in Southern Oregon. With homesite approval already in place and power nearby, this land is primed for your custom build. The owner is also drilling a well, ensuring that the property is nearly ready for construction. Nestled among beautiful mature trees, the accessible homesite offers the perfect blend of privacy and natural beauty. Just 3 miles from the serene Rogue River, this location provides an ideal balance of seclusion and convenience. Embrace the tranquility and charm of Southern Oregon on this stunning piece of land.

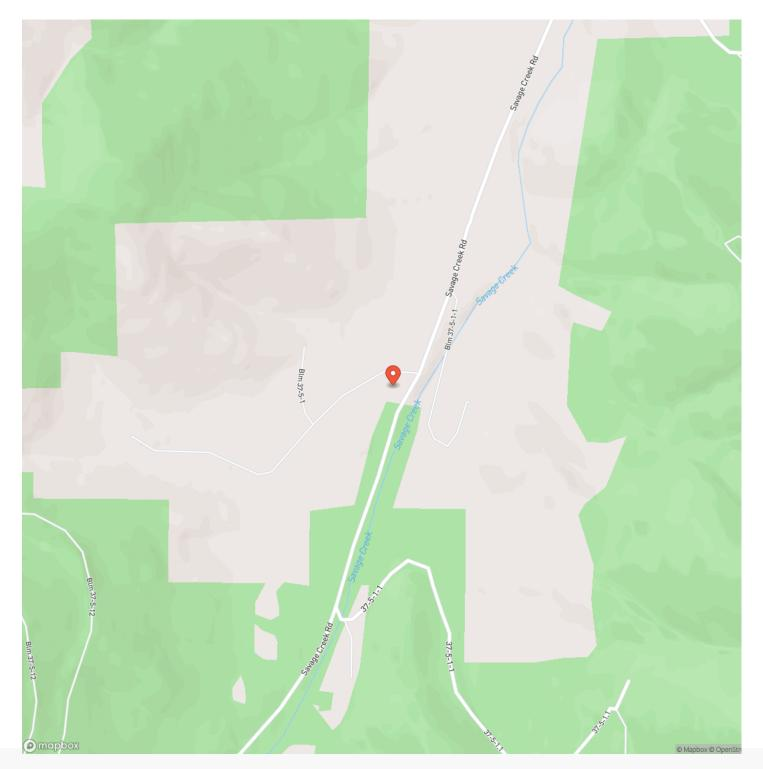






MORE INFO ONLINE:

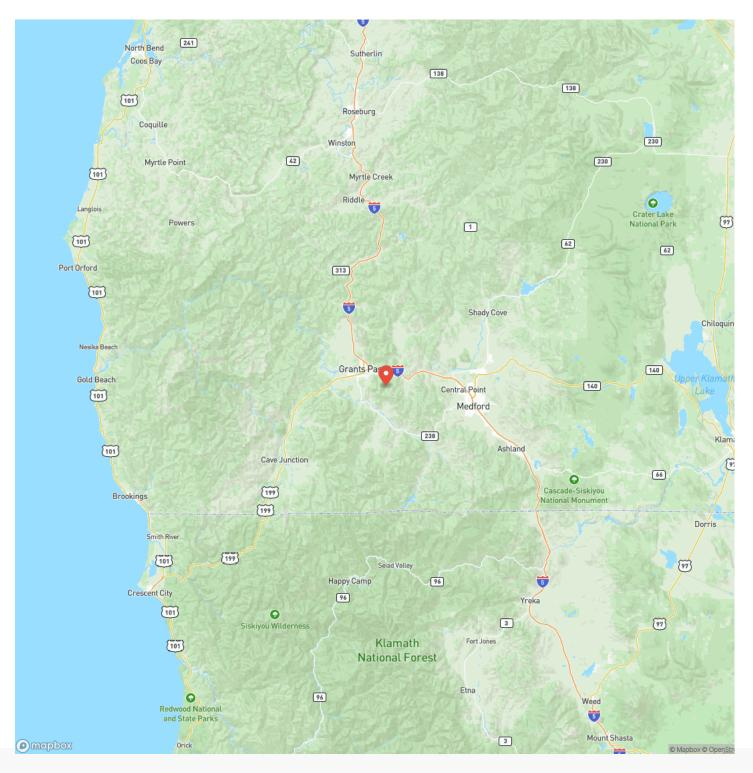
Locator Map





MORE INFO ONLINE:

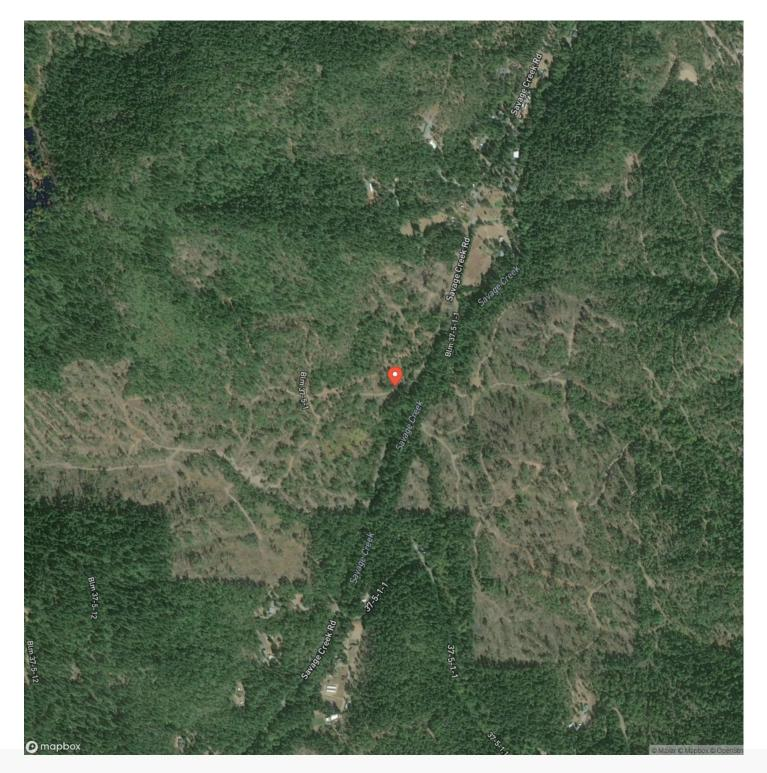
Locator Map





MORE INFO ONLINE:

Satellite Map





MORE INFO ONLINE:

LISTING REPRESENTATIVE For more information contact:



Representative

Tom Damon

Mobile (541) 944-2344

Email Tom@landandwildlife.com

Address 2389 Terri Drive

City / State / Zip Medford, OR 97504

<u>NOTES</u>





<u>NOTES</u>

DISCLAIMERS

Information in this brochure is provided solely for information purposes and does not constitute an offer to sell or advertise real estate outside the states in which broker or agent licensed. The information presented has been obtained from sources deemed to be reliable, but is not guaranteed or warranted by the agent, broker, or the sellers of these properties. This offering is subject to errors, omissions, prior sale, price change, correction or withdrawal from the market without notice. All references to age, square footage, income, expenses, acreage, carrying capacity, and land classification, etc. are approximate. Prospective buyers are chargeable with and expected to conduct their own independent investigation of the information and the property and to rely only on those results. Sellers reserve the right to accept or reject any and all offers without liability to any buyer or cooperating broker.

Maps are provided for illustration purposes only, the accuracy is not warranted. Parcels on interactive maps are not adjusted to match aerial backgrounds. This information is for reference purposes only and is not a legal document. Data maps contain errors. The seller and seller's agent are making known to all potential buyers that there may be variations between the location of the existing fence lines and the legal description of the deeded property. Seller and seller's agent make no warranties with regard to the location of the fence lines in relationship to the deeded property lines, nor does the Seller make any warranties or representations with regard to the specific acreage contained within the fenced property lines. Seller is selling the property in an "as is" condition, which includes the location of the fences as they exist. Boundaries shown on the accompanying maps are approximate, based on county parcel data. The maps are not to scale. The accuracy of the maps is not guaranteed. Prospective buyers are encouraged to verify fence lines, deeded property lines and acreages using a licensed surveyor at their own expense.



Land and Wildlife LLC Serving Oregon, Washington, and Idaho Medford, OR 97504 (866) 559-3478 https://www.landleader.com/brokerage/land-and-wildlife-llc

