19 Beautiful Acres with Water Access Lot 12 Bartlett Road Belgrade, ME 04917

\$130,000 19.650± Acres Kennebec County









SUMMARY

Address

Lot 12 Bartlett Road

City, State Zip

Belgrade, ME 04917

County

Kennebec County

Type

Riverfront, Undeveloped Land, Recreational Land, Lot

Latitude / Longitude

31.968599 / -99.901813

Acreage

19.650

Price

\$130,000

Property Website

https://www.landleader.com/property/19-beautiful-acres-withwater-access-kennebec-maine/54856/









PROPERTY DESCRIPTION

Where else can you get 19 acres of beautiful land with access to Hoyt Brook, Sanford Brook, Belgrade Stream and Messalonskee Lake? 19.4 acres available with 2 slabs on Bartlett Road with 1980' of road frontage and 2175' of water frontage on Hoyt Brook and .25 acre available with 200' of road frontage on Bog Road and 235' of water frontage on Sanford Brook. Both brooks lead to Belgrade Stream which leads to Messalonskee. The Bog Road parcel would be ideal for your RV while you build on Bartlett Road. Lots of possibilities!

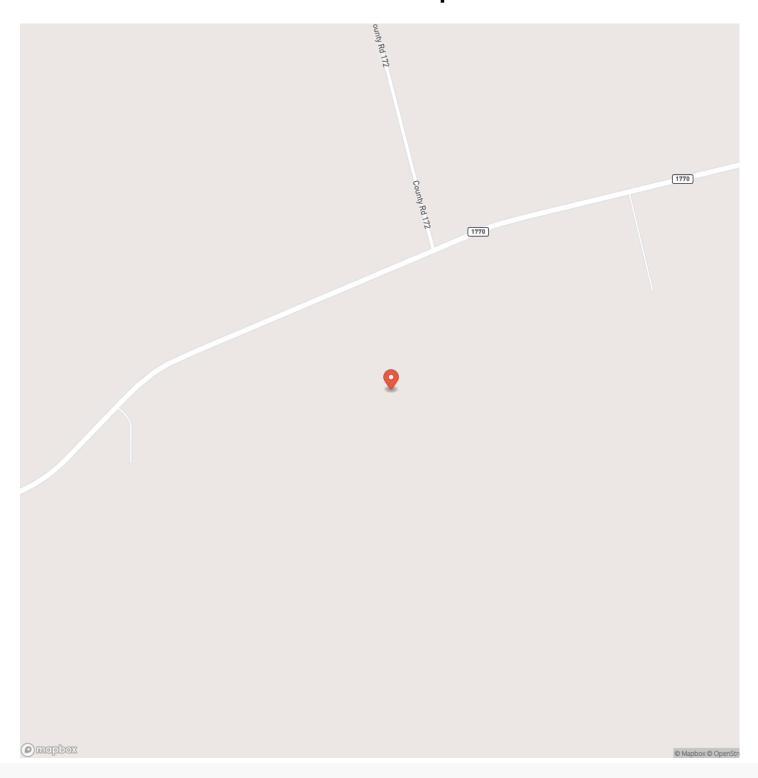






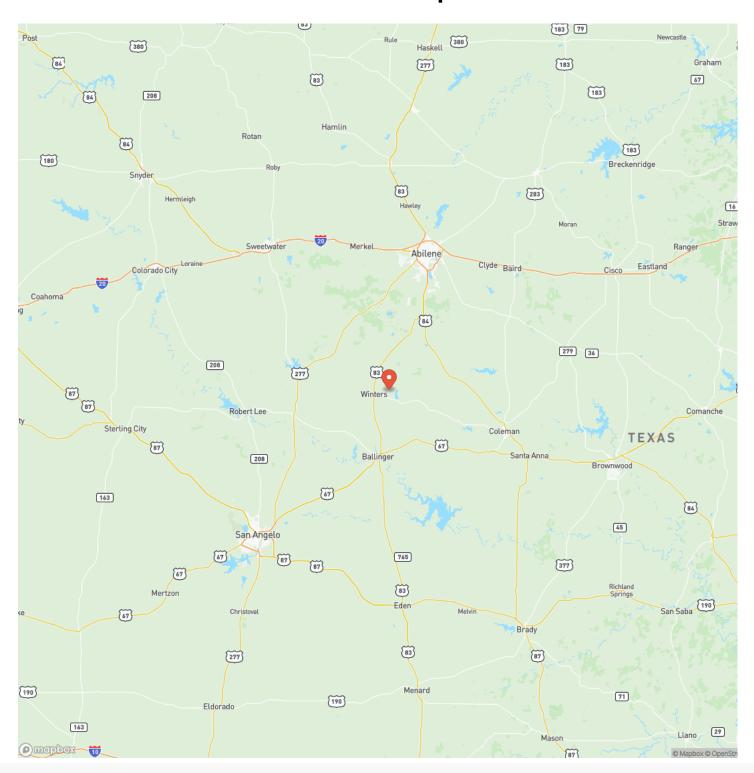
MORE INFO ONLINE: MaineOutdoorProperties.net

Locator Map





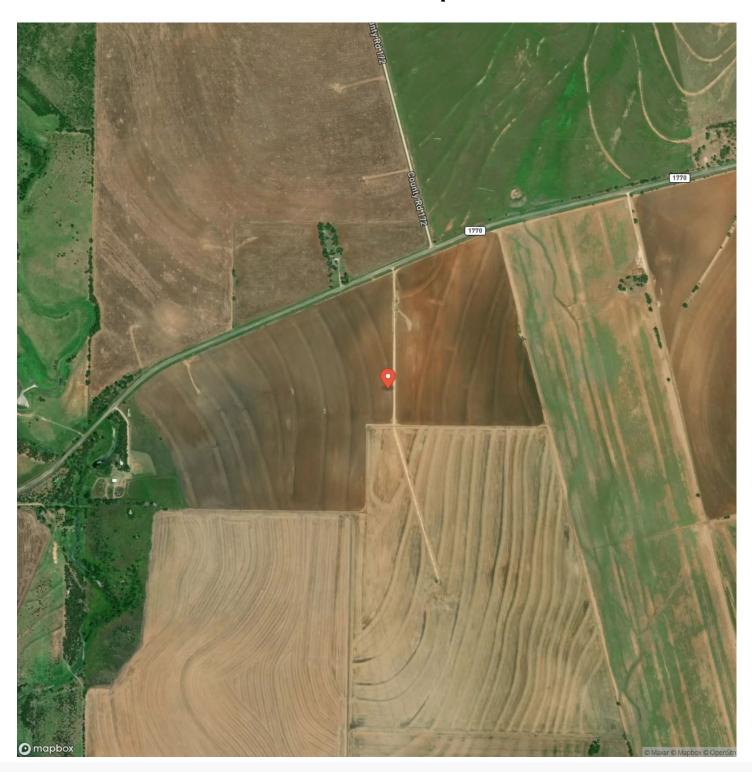
Locator Map





MORE INFO ONLINE:

Satellite Map





MORE INFO ONLINE:

LISTING REPRESENTATIVE For more information contact:



Representative

Sally Harvey

Mobile

(207) 653-1555

Emai

sally@maineoutdoorproperties.net

Address

32 Pritham Avenue

City / State / Zip

Greenville, ME 04441

<u>NOTES</u>			



NOTES	



DISCLAIMERS

Information in this brochure is provided solely for information purposes and does not constitute an offer to sell or advertise real estate outside the states in which broker or agent licensed. The information presented has been obtained from sources deemed to be reliable, but is not guaranteed or warranted by the agent, broker, or the sellers of these properties. This offering is subject to errors, omissions, prior sale, price change, correction or withdrawal from the market without notice. All references to age, square footage, income, expenses, acreage, carrying capacity, and land classification, etc. are approximate. Prospective buyers are chargeable with and expected to conduct their own independent investigation of the information and the property and to rely only on those results. Sellers reserve the right to accept or reject any and all offers without liability to any buyer or cooperating broker.

Maps are provided for illustration purposes only, the accuracy is not warranted. Parcels on interactive maps are not adjusted to match aerial backgrounds. This information is for reference purposes only and is not a legal document. Data maps contain errors. The seller and seller's agent are making known to all potential buyers that there may be variations between the location of the existing fence lines and the legal description of the deeded property. Seller and seller's agent make no warranties with regard to the location of the fence lines in relationship to the deeded property lines, nor does the Seller make any warranties or representations with regard to the specific acreage contained within the fenced property lines. Seller is selling the property in an "as is" condition, which includes the location of the fences as they exist. Boundaries shown on the accompanying maps are approximate, based on county parcel data. The maps are not to scale. The accuracy of the maps is not guaranteed. Prospective buyers are encouraged to verify fence lines, deeded property lines and acreages using a licensed surveyor at their own expense.



MORE INFO ONLINE:

Maine Outdoor Properties Team at Realty of Maine
458 Main St
Bangor, ME 04401
(207) 852-7577
MaineOutdoorProperties.net

