
Young Timber Tract 37 County Road 410 Fredericktown, MO 63645 **\$103,000** 24.350± Acres Madison County





MORE INFO ONLINE:

Young Timber Tract 37 Fredericktown, MO / Madison County

SUMMARY

Address County Road 410

City, State Zip Fredericktown, MO 63645

County Madison County

Туре

Recreational Land, Hunting Land, Horse Property

Latitude / Longitude 40.439807 / -91.656638

Taxes (Annually) 30

Acreage 24.350

Price \$103,000

Property Website

https://livingthedreamland.com/property/young-timber-tract-37-madison-missouri/53553/










MORE INFO ONLINE:

PROPERTY DESCRIPTION

DEER HUNTER AND RECREATION ENTHUSIAST DREAM 24.350+/- YOUNG TIMBER TRACK. Just minutes outside of Fredericktown MO, only an hour and a half south of St. Iouis and 40 minutes north of Poplar Bluff. Close to Thousands of acres of Mark Twain National forest for continued hunting with family and friends. Along with endless opportunities for hiking or SXS riding. Numerous great spots for homesites or a cabin to enjoy your new property. Call today before this one gets away. This Track has two parcel #'s 14-1.1-01-000-000-002.04S & 14-1.2-02-000-000-005.000



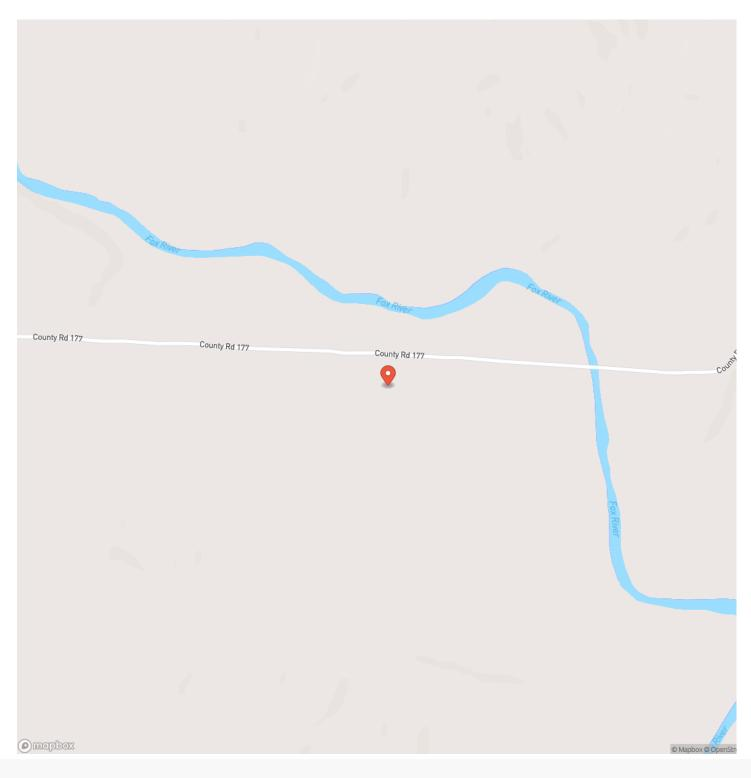
MORE INFO ONLINE:



MORE INFO ONLINE:



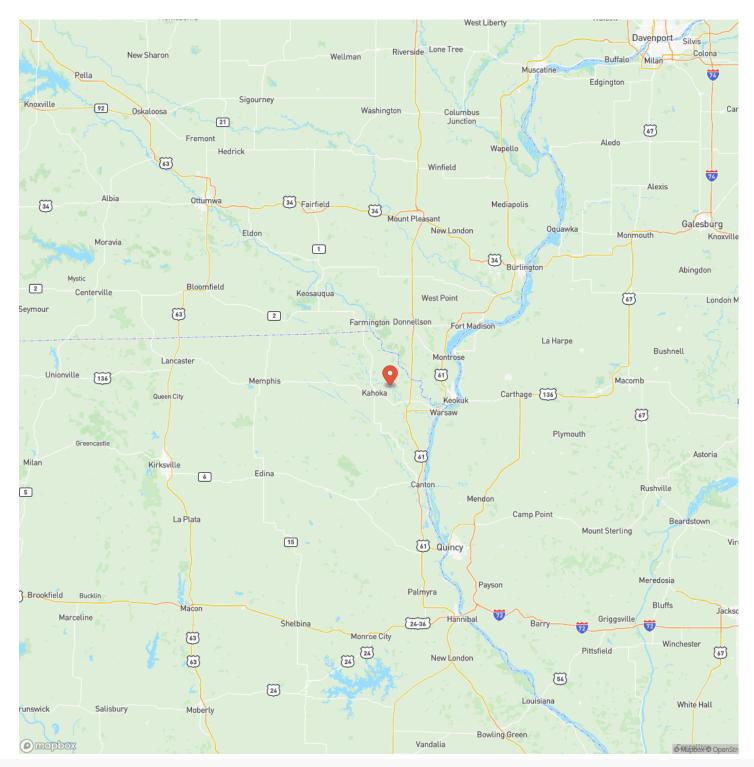
Locator Map





MORE INFO ONLINE:


Locator Map



MORE INFO ONLINE:



Satellite Map





MORE INFO ONLINE:

LISTING REPRESENTATIVE For more information contact:



Representative

Lance Cureton

Mobile (573) 561-4400

Email lance@livingthedreamland.com

Address 515 S. Franklin St.

City / State / Zip Cuba, MO 65453

<u>NOTES</u>



MORE INFO ONLINE:

NOTES	



MORE INFO ONLINE:

DISCLAIMERS

Information in this brochure is provided solely for information purposes and does not constitute an offer to sell or advertise real estate outside the states in which broker or agent licensed. The information presented has been obtained from sources deemed to be reliable, but is not guaranteed or warranted by the agent, broker, or the sellers of these properties. This offering is subject to errors, omissions, prior sale, price change, correction or withdrawal from the market without notice. All references to age, square footage, income, expenses, acreage, carrying capacity, and land classification, etc. are approximate. Prospective buyers are chargeable with and expected to conduct their own independent investigation of the information and the property and to rely only on those results. Sellers reserve the right to accept or reject any and all offers without liability to any buyer or cooperating broker.

Maps are provided for illustration purposes only, the accuracy is not warranted. Parcels on interactive maps are not adjusted to match aerial backgrounds. This information is for reference purposes only and is not a legal document. Data maps contain errors. The seller and seller's agent are making known to all potential buyers that there may be variations between the location of the existing fence lines and the legal description of the deeded property. Seller and seller's agent make no warranties with regard to the location of the fence lines in relationship to the deeded property lines, nor does the Seller make any warranties or representations with regard to the specific acreage contained within the fenced property lines. Seller is selling the property in an "as is" condition, which includes the location of the fences as they exist. Boundaries shown on the accompanying maps are approximate, based on county parcel data. The maps are not to scale. The accuracy of the maps is not guaranteed. Prospective buyers are encouraged to verify fence lines, deeded property lines and acreages using a licensed surveyor at their own expense.



MORE INFO ONLINE:

Living The Dream Outdoor Properties 100 Chesterfield Parkway Chesterfield, MO 63005 (855) 289-3478 https://livingthedreamland.com/



MORE INFO ONLINE: