713 off Sugar Tree Branch Rd Sugar Tree Branch Road Wallingford, KY 41093

\$1,050,000 713± Acres Fleming County









### 713 off Sugar Tree Branch Rd Wallingford, KY / Fleming County

### **SUMMARY**

**Address** 

Sugar Tree Branch Road

City, State Zip

Wallingford, KY 41093

County

Fleming County

Type

Hunting Land, Recreational Land

Latitude / Longitude

38.3912 / -83.5018

Taxes (Annually)

1726

**Acreage** 

713

Price

\$1,050,000

### **Property Website**

https://livingthedreamland.com/property/713-off-sugar-tree-branch-rd-fleming-kentucky/48760/









# 713 off Sugar Tree Branch Rd Wallingford, KY / Fleming County

### **PROPERTY DESCRIPTION**

Properties like this aren't available often! Just a touch over 713 acres, this property offers extensive recreational opportunities and would make for a beautiful, secluded estate. Vast array of wildlife, including quality deer and turkey populations. Quality ATV roads allow easily traversable access across the landscape. Topography ranges from flat bottomland, rolling hills to steep ridges. If you are looking for a property that offers breathtaking views, large amounts of acreage and fantasitc hunting/recreational opportunities, then look no further! The possibilities are endless.

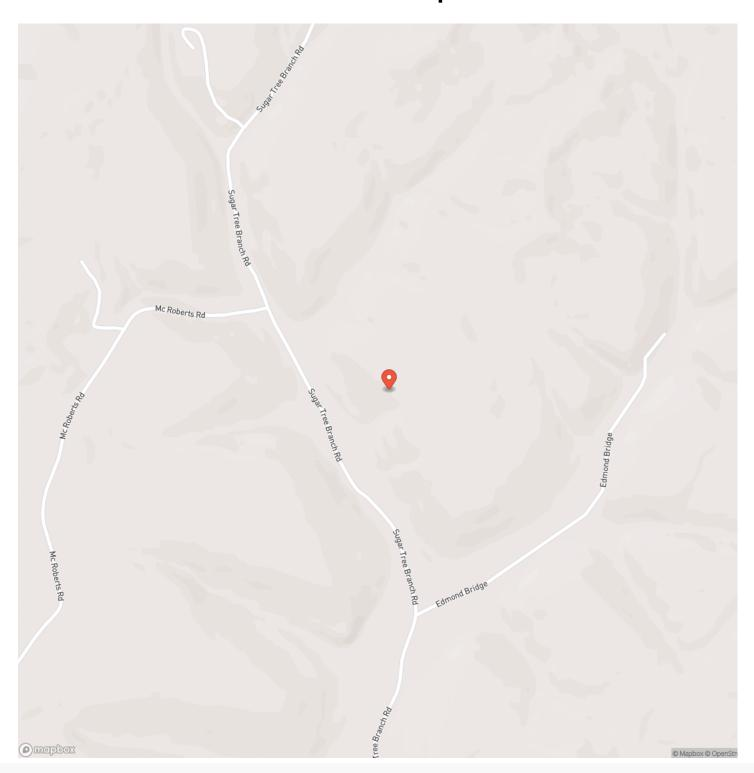


## 713 off Sugar Tree Branch Rd Wallingford, KY / Fleming County



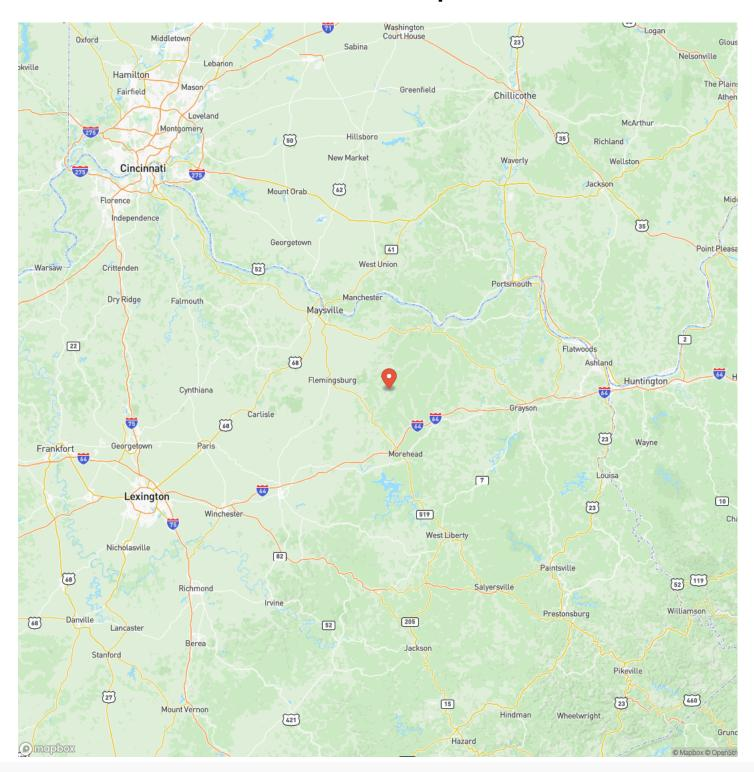


# **Locator Map**



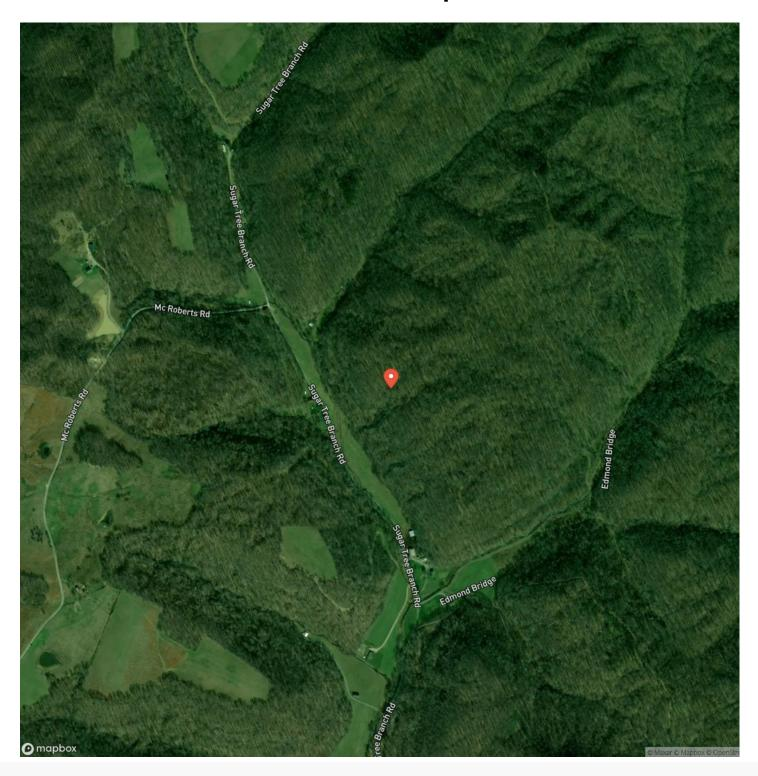


## **Locator Map**





# **Satellite Map**





### 713 off Sugar Tree Branch Rd Wallingford, KY / Fleming County

# LISTING REPRESENTATIVE For more information contact:



Representative

Chandler Stepp

Mobile

(678) 863-7391

**Email** 

chandler@livingthedreamland.com

**Address** 

City / State / Zip

Morehead, KY 40351

| <u>NOTES</u> |  |  |
|--------------|--|--|
|              |  |  |
|              |  |  |
|              |  |  |
|              |  |  |
|              |  |  |
|              |  |  |
|              |  |  |
|              |  |  |
|              |  |  |
|              |  |  |
|              |  |  |
|              |  |  |



| NOTES |   |
|-------|---|
|       |   |
|       | — |
|       |   |
|       |   |
|       |   |
|       |   |
|       |   |
|       |   |
|       |   |
|       | _ |
|       | _ |
|       | _ |
|       | _ |
|       | _ |
|       | _ |
|       | _ |
|       |   |
|       | — |
|       | _ |
|       | _ |
|       |   |
|       |   |
|       |   |
|       |   |
|       |   |



#### **DISCLAIMERS**

Information in this brochure is provided solely for information purposes and does not constitute an offer to sell or advertise real estate outside the states in which broker or agent licensed. The information presented has been obtained from sources deemed to be reliable, but is not guaranteed or warranted by the agent, broker, or the sellers of these properties. This offering is subject to errors, omissions, prior sale, price change, correction or withdrawal from the market without notice. All references to age, square footage, income, expenses, acreage, carrying capacity, and land classification, etc. are approximate. Prospective buyers are chargeable with and expected to conduct their own independent investigation of the information and the property and to rely only on those results. Sellers reserve the right to accept or reject any and all offers without liability to any buyer or cooperating broker.

Maps are provided for illustration purposes only, the accuracy is not warranted. Parcels on interactive maps are not adjusted to match aerial backgrounds. This information is for reference purposes only and is not a legal document. Data maps contain errors. The seller and seller's agent are making known to all potential buyers that there may be variations between the location of the existing fence lines and the legal description of the deeded property. Seller and seller's agent make no warranties with regard to the location of the fence lines in relationship to the deeded property lines, nor does the Seller make any warranties or representations with regard to the specific acreage contained within the fenced property lines. Seller is selling the property in an "as is" condition, which includes the location of the fences as they exist. Boundaries shown on the accompanying maps are approximate, based on county parcel data. The maps are not to scale. The accuracy of the maps is not guaranteed. Prospective buyers are encouraged to verify fence lines, deeded property lines and acreages using a licensed surveyor at their own expense.



Living The Dream Outdoor Properties 6484 North Service Rd. Leasburg, MO 65535 (855) 289-3478 https://livingthedreamland.com/

