Lake Shastina Golf Resort 5925 Country Club Drive Weed, CA 96094 \$3,800,000 270± Acres Siskiyou County









SUMMARY

Address

5925 Country Club Drive

City, State Zip

Weed, CA 96094

County

Siskiyou County

Type

Commercial, Recreational Land

Latitude / Longitude

41.510704 / -122.366405

Acreage

270

Price

\$3,800,000

Property Website

https://www.landleader.com/property/lake-shastina-golf-resort-siskiyou-california/48062









PROPERTY DESCRIPTION

Lake Shastina Golf Resort in Siskiyou County, California has been a picturesque destination for golf enthusiasts and vacationers for decades. This Robert Trent Jones par 72 championship course and additional 9-hole links style course offers playability for all levels. The masterpiece has all the challenging golf and scenic beauty one could imagine, with majestic Mount Shasta in its background, scenic ponds, and home to a plethora of wildlife. The firm and fast greens have long been touted as some of the finest in Northern California while the tee boxes offer some of the finest golf vistas you will find anywhere. The wide but challenging fairways are equally well kept by the seasoned golf course staff.

Conveniently located just minutes away from Highway 5 and the Weed airport, 70 minutes to Redding and an easy 4 hours North of Sacramento, providing year-round golf with the beauty of all four seasons.

The professional staff at the restaurant and bar will satisfy your culinary desires and quench your thirst at the "19th hole". The fully stocked pro shop, a swimming pool to relax and cool off, and 15 condominiums provide comfortable accommodations. These condominiums have long been used for "stay & play" packages.

In addition to the 85 new Yamaha golf carts, the maintenance equipment list includes two newer mowers, several tractors, dump truck, two maintenance garages, a well-designed golf cart garage, utility carts, and a golf range picker. This is truly a turnkey operation.

In addition to the busy golf destination, the membership at Lake Shastina Golf Resort provides access to a vibrant community. With 225 members and six different membership types available. The community is inviting, tight-knit, and highly interactive, making events extra special. Just like any well-run organization, the people here make it what it is today.

In terms of alternative activities, there is snow skiing and snowmobiling at Mt. Shasta in winter months and hiking, backpacking, camping, fishing, and boating in summer months. The clean mountain air and natural beauty without the hectic city traffic invites relaxation, peace & inspirational experiences. Whether you are an avid golfer or seeking a profitable venture, this resort is worth a look. Business Opportunities combined with an exciting lifestyle don't come along often; seize the moment - they don't repeat.

Property Highlights:

- 18 Hole Championship par 72 Golf Course
- 9 Hole Scottish Links style par 35 Golf Course
- Designed by Robert Trent Jones Senior & Junior
- Includes 15 Condominiums (9 one BR & 3 two BR)
- Minutes from I-5 & Weed Airport
- Extensive list of golf course equipment
- 85 newer Yamaha 48 Volt Golf Carts (2020)
- 3 Wells producing about 1200 gpm
- Two 75HP pumps, One 40HP & One 7.5HP Pump
- Security System with eight cameras & 10 door contacts
- 864 Solar Panels
- Restaurant & Bar Fixtures with Liquor License
- Over two-hundred active members
- 6,600 sq. ft. Cart Barn
- 8,000 sq. ft. Clubhouse, Pro-shop & Restaurant
- 270 Acres at the Base of Mount Shasta











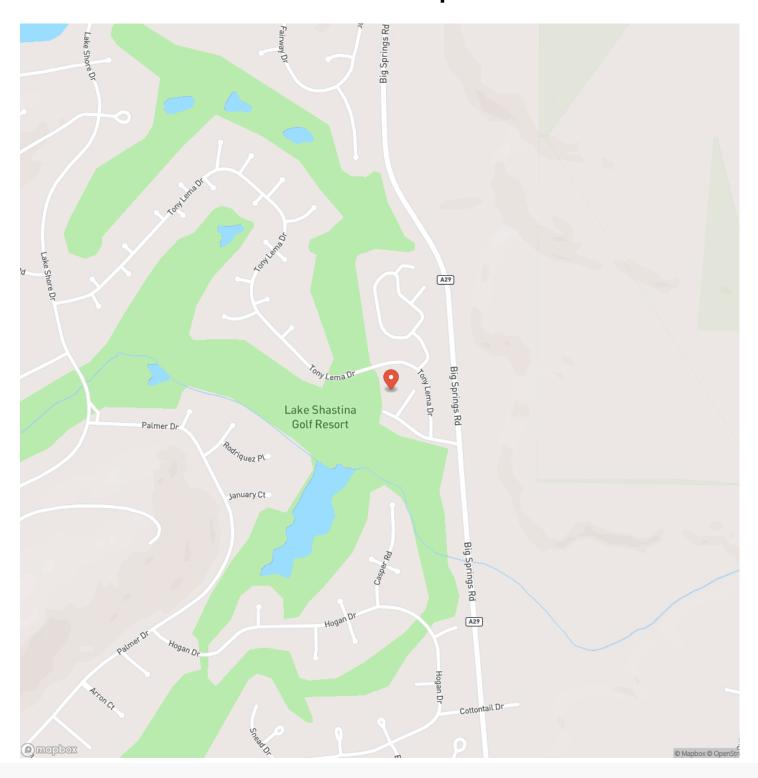






MORE INFO ONLINE:

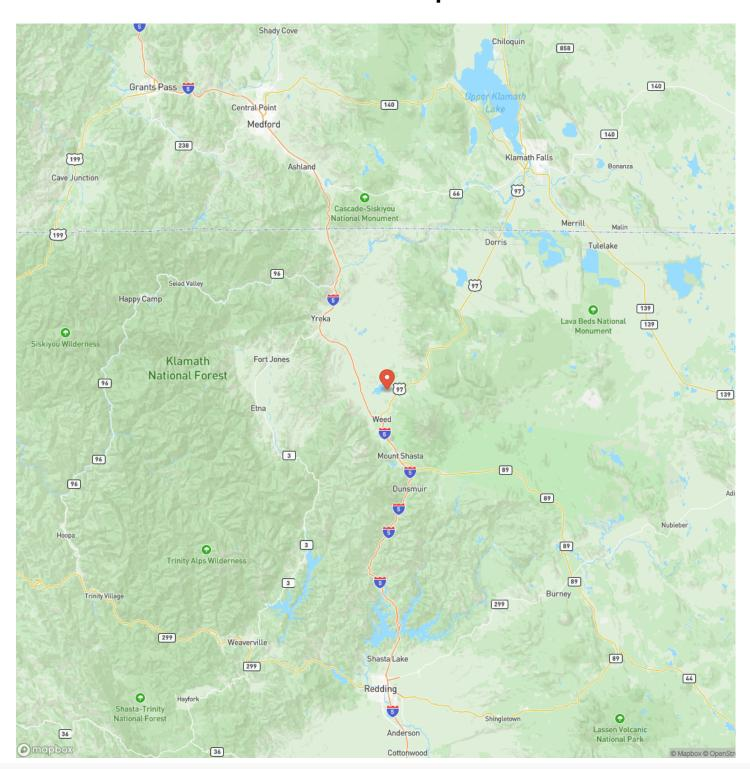
Locator Map





MORE INFO ONLINE:


Locator Map





MORE INFO ONLINE:

Satellite Map





LISTING REPRESENTATIVE For more information contact:



Representative

Brian White

Mobile

(707) 953-3807

Emai

pacificagriculture@yahoo.com

Address

City / State / Zip

Vacaville, CA 95688

NOTES		
-		



<u>NOTES</u>	



DISCLAIMERS

Information in this brochure is provided solely for information purposes and does not constitute an offer to sell or advertise real estate outside the states in which broker or agent licensed. The information presented has been obtained from sources deemed to be reliable, but is not guaranteed or warranted by the agent, broker, or the sellers of these properties. This offering is subject to errors, omissions, prior sale, price change, correction or withdrawal from the market without notice. All references to age, square footage, income, expenses, acreage, carrying capacity, and land classification, etc. are approximate. Prospective buyers are chargeable with and expected to conduct their own independent investigation of the information and the property and to rely only on those results. Sellers reserve the right to accept or reject any and all offers without liability to any buyer or cooperating broker.

Maps are provided for illustration purposes only, the accuracy is not warranted. Parcels on interactive maps are not adjusted to match aerial backgrounds. This information is for reference purposes only and is not a legal document. Data maps contain errors. The seller and seller's agent are making known to all potential buyers that there may be variations between the location of the existing fence lines and the legal description of the deeded property. Seller and seller's agent make no warranties with regard to the location of the fence lines in relationship to the deeded property lines, nor does the Seller make any warranties or representations with regard to the specific acreage contained within the fenced property lines. Seller is selling the property in an "as is" condition, which includes the location of the fences as they exist. Boundaries shown on the accompanying maps are approximate, based on county parcel data. The maps are not to scale. The accuracy of the maps is not guaranteed. Prospective buyers are encouraged to verify fence lines, deeded property lines and acreages using a licensed surveyor at their own expense.



California Outdoor Properties, Inc Serving California Vacaville, CA 95688 (707) 455-4444 californiaoutdoorproperties.com

