
Red Barn Lodge Acres-Tract 1 TBD Highway AT Licking, MO 65542

\$337,500 112.500± Acres Texas County









# Red Barn Lodge Acres-Tract 1 Licking, MO / Texas County

### **SUMMARY**

**Address** 

TBD Highway AT

City, State Zip

Licking, MO 65542

County

**Texas County** 

Type

Farms, Hunting Land, Ranches, Recreational Land

Latitude / Longitude

37.567663 / -91.944755

Acreage

112.500

Price

\$337,500

### **Property Website**

https://livingthedreamland.com/property/red-barn-lodge-acrestract-1-texas-missouri/48152/










# Red Barn Lodge Acres-Tract 1 Licking, MO / Texas County

### **PROPERTY DESCRIPTION**

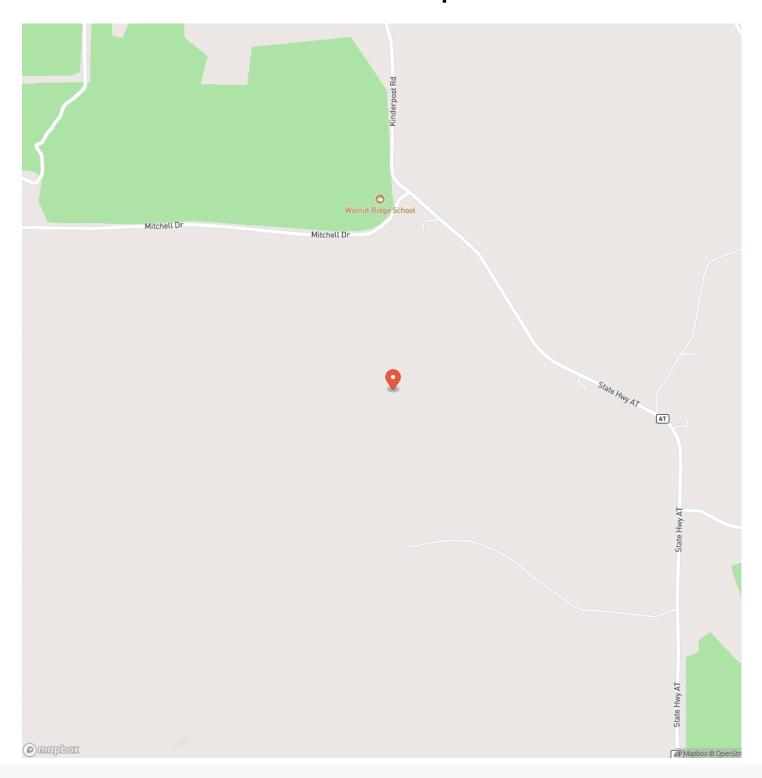
112.5 m/l acres located in Texas County, Mo. This property is mostly wooded and would be a hunter's paradise for the great population of white tail deer and turkey in the area. There is electric nearby to make for a possible build site in the perfect seclusion while still being close to the highway to get to all your amenities and needs.





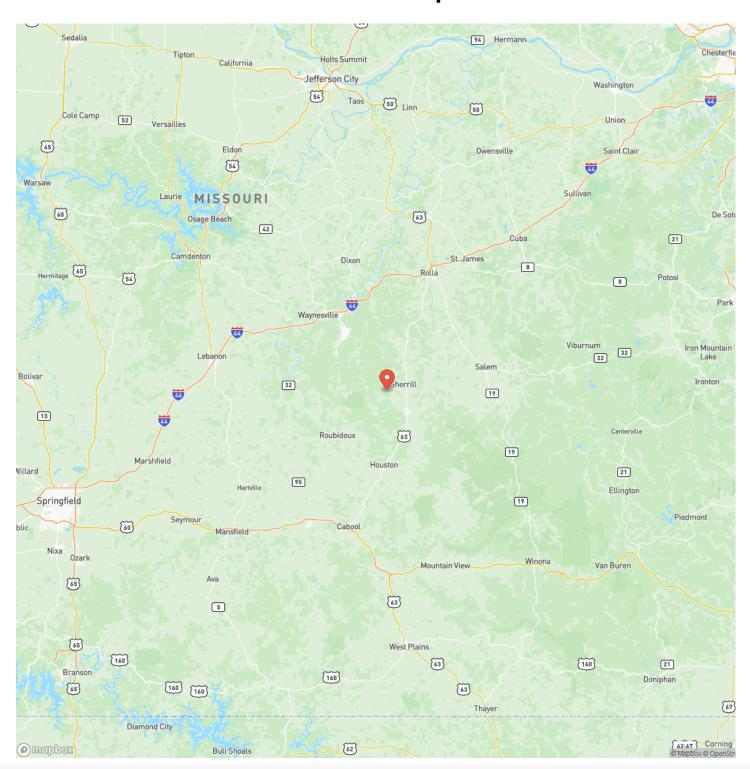


## **Locator Map**





## **Locator Map**





## **Satellite Map**





# Red Barn Lodge Acres-Tract 1 Licking, MO / Texas County

## LISTING REPRESENTATIVE For more information contact:



### Representative

Jeff Browning

#### Mobile

(417) 260-5176

#### Office

(855) 289-3478

#### Email

jwbrowning92@gmail.com

### Address

26435 Sandbar Lane

### City / State / Zip

Laquey, MO 65534

NOTES		



NOTES	



#### **DISCLAIMERS**

Information in this brochure is provided solely for information purposes and does not constitute an offer to sell or advertise real estate outside the states in which broker or agent licensed. The information presented has been obtained from sources deemed to be reliable, but is not guaranteed or warranted by the agent, broker, or the sellers of these properties. This offering is subject to errors, omissions, prior sale, price change, correction or withdrawal from the market without notice. All references to age, square footage, income, expenses, acreage, carrying capacity, and land classification, etc. are approximate. Prospective buyers are chargeable with and expected to conduct their own independent investigation of the information and the property and to rely only on those results. Sellers reserve the right to accept or reject any and all offers without liability to any buyer or cooperating broker.

Maps are provided for illustration purposes only, the accuracy is not warranted. Parcels on interactive maps are not adjusted to match aerial backgrounds. This information is for reference purposes only and is not a legal document. Data maps contain errors. The seller and seller's agent are making known to all potential buyers that there may be variations between the location of the existing fence lines and the legal description of the deeded property. Seller and seller's agent make no warranties with regard to the location of the fence lines in relationship to the deeded property lines, nor does the Seller make any warranties or representations with regard to the specific acreage contained within the fenced property lines. Seller is selling the property in an "as is" condition, which includes the location of the fences as they exist. Boundaries shown on the accompanying maps are approximate, based on county parcel data. The maps are not to scale. The accuracy of the maps is not guaranteed. Prospective buyers are encouraged to verify fence lines, deeded property lines and acreages using a licensed surveyor at their own expense.



Living The Dream Outdoor Properties 100 Chesterfield Parkway Chesterfield, MO 63005 (855) 289-3478 https://livingthedreamland.com/

