Pipers Patch Farms LLC 1512 CHEROKEE CANAL RD Gridley, CA 95948 \$1,999,999 502± Acres Butte County





MORE INFO ONLINE:



Pipers Patch Farms LLC Gridley, CA / Butte County

SUMMARY

Address 1512 CHEROKEE CANAL RD

City, State Zip Gridley, CA 95948

County Butte County

Type Hunting Land, Recreational Land

Latitude / Longitude 39.352842 / -121.875

Acreage 502

Price \$1,999,999

Property Website

https://www.landleader.com/property/pipers-patch-farms-llcbutte-california/47605







MORE INFO ONLINE:



PROPERTY DESCRIPTION

An incredible and rare opportunity to purchase 25% of the legendary Pipers Patch in the historic Butte Sink. Originally developed by Ken Hofmann, Pipers Patch operates as an LLC. The property features 502 acres of some of the finest wetland habitat in North America and is nestled at the foot of the Sutter Buttes which is approximately 60 miles North of Sacramento. The amenities are impressive; There are 10 standup blinds – 1 pit blind, a beautiful fully furnished clubhouse where you gather for meals and entertainment; a wing of four private guest rooms, with two main suites. Large shop for your equipment and gentlemen to clean your birds. Pipers Patch is exclusive yet casual and friendly. The interior of the Butte Sink is comprised of roughly 50 duck clubs which encompass roughly 18,000 acres, nestled on the valley floor. Gray Lodge Wildlife Area provides another contiguous 10,000 acres. This habitat is fed and flooded by Butte Creek and is defined by a matrix of marsh, tules, shallow waterways and uplands with oaks and willows. It's one of the last truly wild places left in the Sacramento Valley.

Property Highlights:

- Sportsman's paradise is set in historic Butte Sink.
- 25% Ownership.
- 502 acres of premier waterfowl hunting in Butte County.
- 10 standup blinds 1 pit blind.
- +/- 2,500 sqft Clubhouse with 4 guest suites & 2 main suites.
- Wetland habitat supplied by Reclamation District, Gridley Biggs Water District.
- In addition, there are 2 agricultural wells and 1 domestic.
- The club sits northwest of the Gray Lodge Wildlife Refuge.
- Gray Lodge Wildlife Refuge is home to millions of migratory waterfowl each year.
- Hunting includes duck, dove and deer.
- 2hrs +/- from the Bay Area.

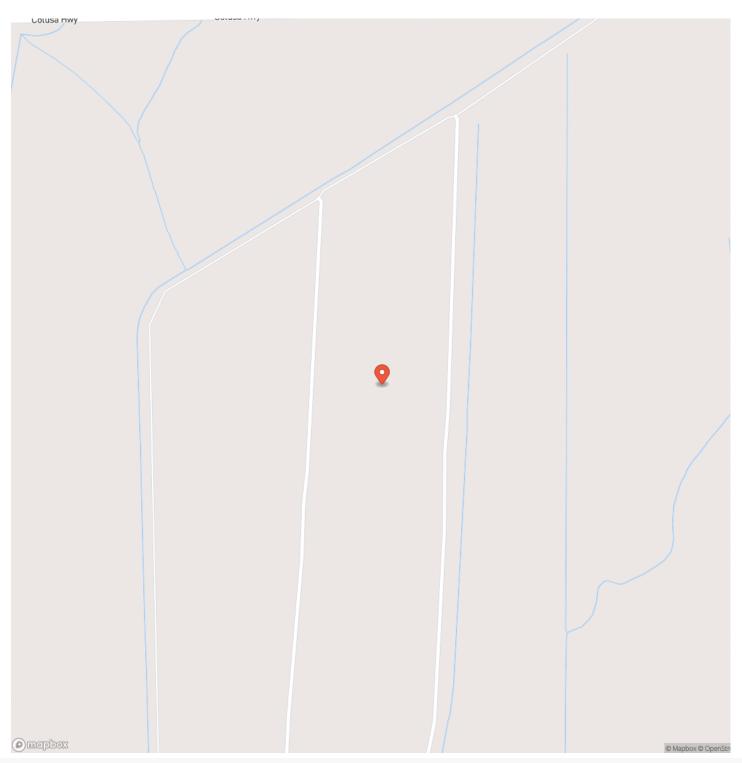




MORE INFO ONLINE:

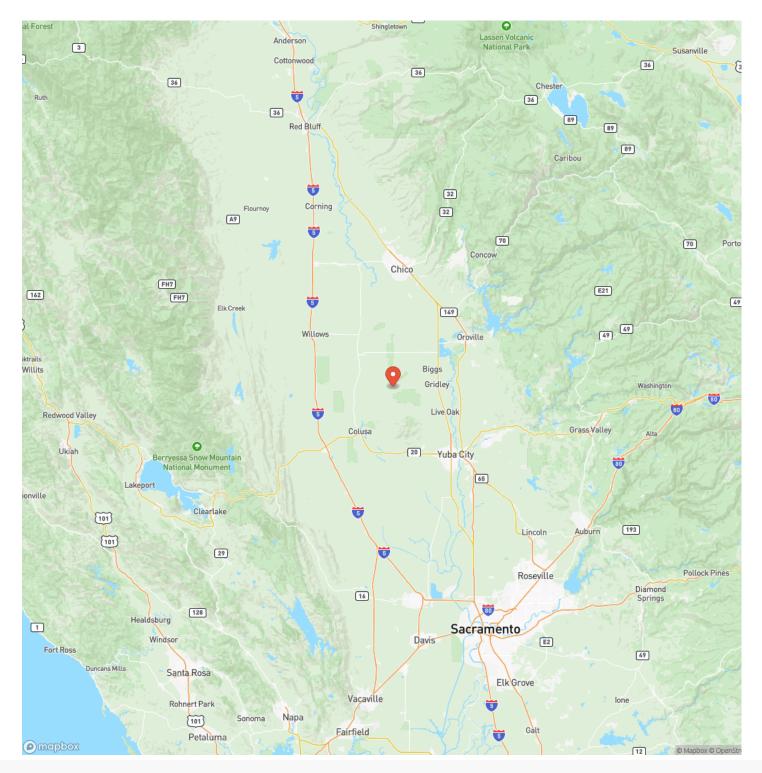









Locator Map



California OUTDOOR PROPERTIES

Satellite Map





MORE INFO ONLINE:

LISTING REPRESENTATIVE For more information contact:



Representative John Ward

Mobile (415) 215-8728

Email jward@caoutdoorproperties.com

Address 707 Merchant Street

City / State / Zip Vacaville, CA 95688

<u>NOTES</u>



<u>NOTES</u>			

DISCLAIMERS

Information in this brochure is provided solely for information purposes and does not constitute an offer to sell or advertise real estate outside the states in which broker or agent licensed. The information presented has been obtained from sources deemed to be reliable, but is not guaranteed or warranted by the agent, broker, or the sellers of these properties. This offering is subject to errors, omissions, prior sale, price change, correction or withdrawal from the market without notice. All references to age, square footage, income, expenses, acreage, carrying capacity, and land classification, etc. are approximate. Prospective buyers are chargeable with and expected to conduct their own independent investigation of the information and the property and to rely only on those results. Sellers reserve the right to accept or reject any and all offers without liability to any buyer or cooperating broker.

Maps are provided for illustration purposes only, the accuracy is not warranted. Parcels on interactive maps are not adjusted to match aerial backgrounds. This information is for reference purposes only and is not a legal document. Data maps contain errors. The seller and seller's agent are making known to all potential buyers that there may be variations between the location of the existing fence lines and the legal description of the deeded property. Seller and seller's agent make no warranties with regard to the location of the fence lines in relationship to the deeded property lines, nor does the Seller make any warranties or representations with regard to the specific acreage contained within the fenced property lines. Seller is selling the property in an "as is" condition, which includes the location of the fences as they exist. Boundaries shown on the accompanying maps are approximate, based on county parcel data. The maps are not to scale. The accuracy of the maps is not guaranteed. Prospective buyers are encouraged to verify fence lines, deeded property lines and acreages using a licensed surveyor at their own expense.



California Outdoor Properties, Inc Serving California Vacaville, CA 95688 (707) 455-4444 californiaoutdoorproperties.com

