Scott County Farmhouse 885 County Highway 529 Sikeston, MO 63801 \$375,000 8± Acres Scott County









SUMMARY

Address

885 County Highway 529

City, State Zip

Sikeston, MO 63801

County

Scott County

Type

Residential Property, Hunting Land, Farms

Latitude / Longitude

36.9459 / -89.5162

Taxes (Annually)

964

Dwelling Square Feet

2760

Bedrooms / Bathrooms

4/2

Acreage

8

Price

\$375,000

Property Website

https://livingthedreamland.com/property/scott-county-farmhouse-scott-missouri/46851/









PROPERTY DESCRIPTION

This property consists of 8+/- acres and includes a 2760 sqft newly remodeled home along with a 30x60 shop. The property is mostly fenced with woven wire which is great for a variety of livestock. The pictures of the inside of the house speak for themselves with a modern day farmhouse style. With 2 large garage doors on the shop, it would be great for vehicle and equipment storage. Conveniently located 10min north of Sikeston, 30min south of Cape Girardeau and 5min from I55.









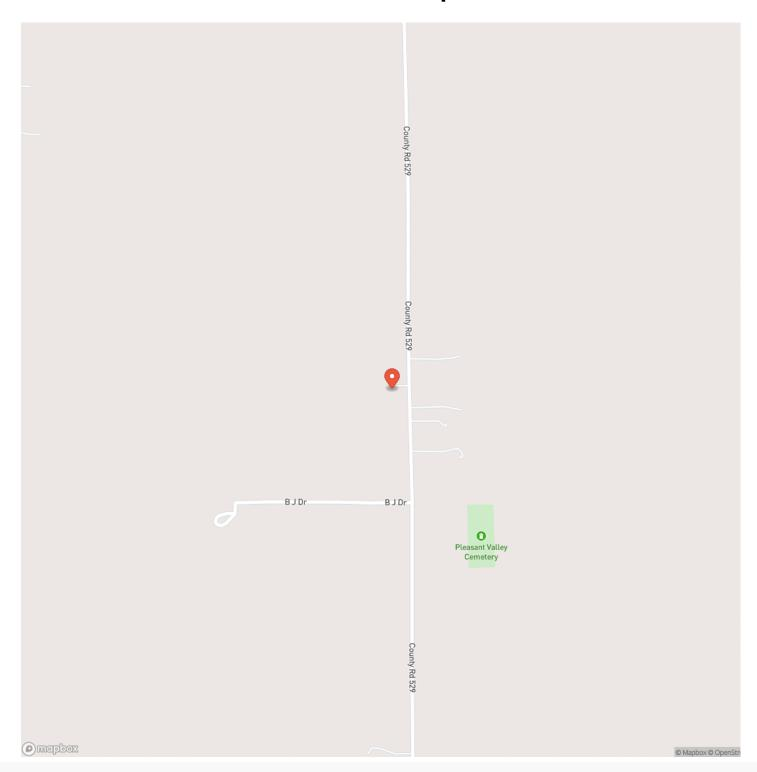






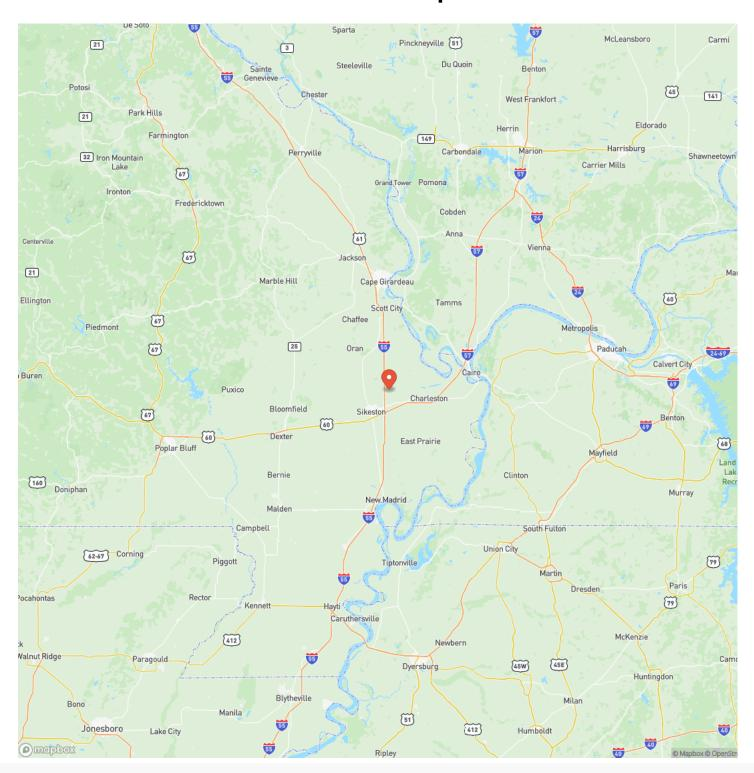


Locator Map






Locator Map





Satellite Map





LISTING REPRESENTATIVE For more information contact:



Representative

Geoff Myers

Mobile

(573) 382-6544

Email

geoff@livingthedreamland.com

Address

100 Chesterfield Parkway

City / State / Zip

Chesterfield, MO 63005

<u>NOTES</u>			



NOTES	
	_
	_
	_
	_
	_
	_
	_
	_
	_
	_
	_
	_
	_
	_
	_
	_
	_
	_
	_
	_



DISCLAIMERS

Information in this brochure is provided solely for information purposes and does not constitute an offer to sell or advertise real estate outside the states in which broker or agent licensed. The information presented has been obtained from sources deemed to be reliable, but is not guaranteed or warranted by the agent, broker, or the sellers of these properties. This offering is subject to errors, omissions, prior sale, price change, correction or withdrawal from the market without notice. All references to age, square footage, income, expenses, acreage, carrying capacity, and land classification, etc. are approximate. Prospective buyers are chargeable with and expected to conduct their own independent investigation of the information and the property and to rely only on those results. Sellers reserve the right to accept or reject any and all offers without liability to any buyer or cooperating broker.

Maps are provided for illustration purposes only, the accuracy is not warranted. Parcels on interactive maps are not adjusted to match aerial backgrounds. This information is for reference purposes only and is not a legal document. Data maps contain errors. The seller and seller's agent are making known to all potential buyers that there may be variations between the location of the existing fence lines and the legal description of the deeded property. Seller and seller's agent make no warranties with regard to the location of the fence lines in relationship to the deeded property lines, nor does the Seller make any warranties or representations with regard to the specific acreage contained within the fenced property lines. Seller is selling the property in an "as is" condition, which includes the location of the fences as they exist. Boundaries shown on the accompanying maps are approximate, based on county parcel data. The maps are not to scale. The accuracy of the maps is not guaranteed. Prospective buyers are encouraged to verify fence lines, deeded property lines and acreages using a licensed surveyor at their own expense.



Living The Dream Outdoor Properties 515 S. Franklin St Cuba, MO 65453 (855) 289-3478 https://livingthedreamland.com/

