State Line Gem State Line Road Hoosick, NY 12090

\$299,900 124.390± Acres Rensselaer County









State Line Gem Hoosick, NY / Rensselaer County

SUMMARY

Address

State Line Road

City, State Zip

Hoosick, NY 12090

County

Rensselaer County

Турє

Hunting Land, Recreational Land, Undeveloped Land, Timberland

Latitude / Longitude

42.9436 / -73.5727

Taxes (Annually)

6198

Acreage

124.390

Price


\$299,900

Property Website

https://www.landleader.com/property/state-line-gem-rensselaer-new-york/45390









MORE INFO ONLINE:

State Line Gem Hoosick, NY / Rensselaer County

PROPERTY DESCRIPTION

This property is a pristine gem, located near the New York/Vermont state line. You'll feel peace and tranquility as you walk the mowed trail along the stream, and deeper into the property, through a forest of red and sugar maple, oaks, birch, and beech. The property offers many potential home sites, whether close to the road or tucked farther in for more privacy. It also provides much for recreation enthusiasts, including ATV and horseback riding, winter sports, and both small and big game hunting.

The State Line Gem property has an agricultural past, evidenced by stone walls, wire fence, and pasture trees; that past could be resurrected with the development of a hobby or farm business. Possibilities include maple sugaring, animal pasturing, mushroom production, firewood, and timber. A recent timber inventory estimates that there is over 300,000 board feet of mixed hardwood timber, including sugar maple, red maple, and red oak, presenting a great opportunity to manage your own woodlot for timber, wildlife, or maple sugaring. The inventory estimates ~34 potential taps per acre, or ~4,200 total taps. The topography is favorable for gravity flow of sap to a collection point on the property, or maple sap could be pumped roadside.

Outdoor recreation businesses are booming in New York State, with people seeking to be closer to nature and rural lifestyles, but within reasonable distance of major urban areas. With its location in beautiful Washington County and proximity to Vermont attractions, it is easy to envision developing this site for luxury tent or yurt camping.

In addition to potential business opportunities, the State Line Gem property would be ideal for a single-family home or family compound with a private interior road. Electric service is available at the road frontage. Farther into the property, selective tree cutting from heights of land may offer long-distance views toward the Green Mountains of Vermont, so an off-grid home or cabin might be your preferred option. Siting a pond in a low-lying area poses another possibility for a picturesque home site. Interior trails offer great access for whatever you might choose to do on the property.

A short section of perennial stream passes through the property, offering a visual and acoustic aesthetic, as well as being an important attraction for wildlife. This unnamed stream is a tributary of the Walloomsac River, a well-known trout fishery. The Walloomsac River, less than a mile from this property, is stocked yearly with several thousand brown and rainbow trout.

The State Line Gem property is situated in a very desirable region, just minutes from Bennington, VT and Hoosick Falls, NY, and a short drive from National Forest Lands and several thousand acres of State Forest. The region is a mix of farm and forest, rolling hills and rivers, affording that tranquil rural character, while being within easy striking distance of amenities and attractions.

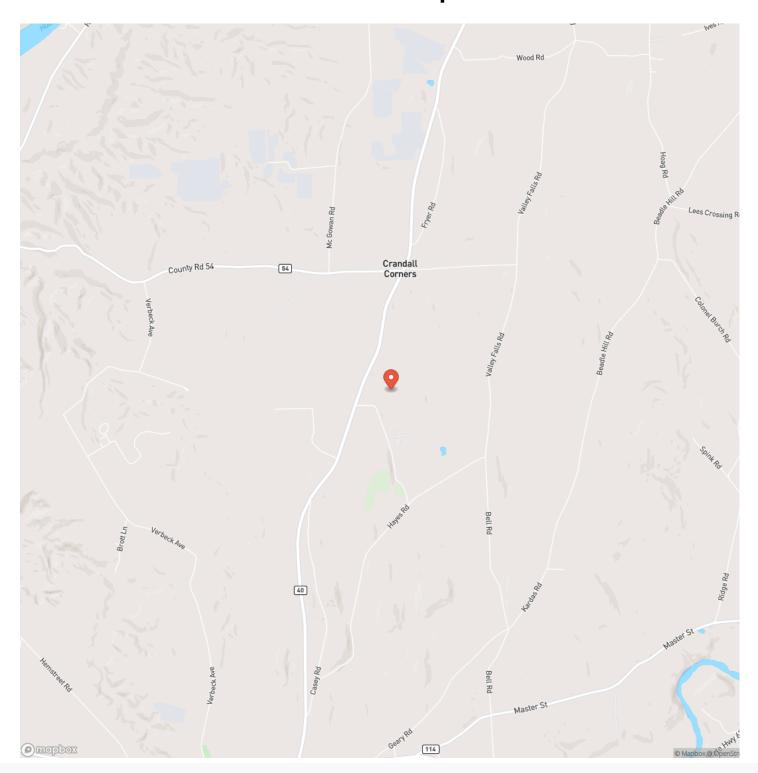


MORE INFO ONLINE:





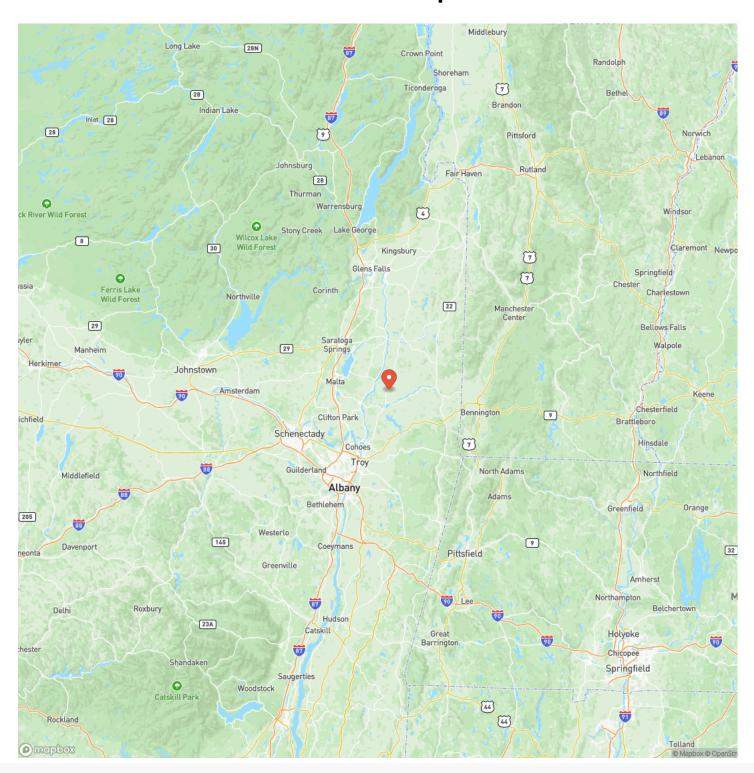
Locator Map





MORE INFO ONLINE:


Locator Map





MORE INFO ONLINE:

Satellite Map





MORE INFO ONLINE:

State Line Gem Hoosick, NY / Rensselaer County

LISTING REPRESENTATIVE For more information contact:



Representative

John Odonnell

Mobile

(518) 538-3373

Emai

jodonnell@timberlandrealty.net

Address

POB 428 135 Pack Forest Road

City / State / Zip

Warrensburg, NY 12885

NOTES			



MORE INFO ONLINE:

<u>NOTES</u>



DISCLAIMERS

Information in this brochure is provided solely for information purposes and does not constitute an offer to sell or advertise real estate outside the states in which broker or agent licensed. The information presented has been obtained from sources deemed to be reliable, but is not guaranteed or warranted by the agent, broker, or the sellers of these properties. This offering is subject to errors, omissions, prior sale, price change, correction or withdrawal from the market without notice. All references to age, square footage, income, expenses, acreage, carrying capacity, and land classification, etc. are approximate. Prospective buyers are chargeable with and expected to conduct their own independent investigation of the information and the property and to rely only on those results. Sellers reserve the right to accept or reject any and all offers without liability to any buyer or cooperating broker.

Maps are provided for illustration purposes only, the accuracy is not warranted. Parcels on interactive maps are not adjusted to match aerial backgrounds. This information is for reference purposes only and is not a legal document. Data maps contain errors. The seller and seller's agent are making known to all potential buyers that there may be variations between the location of the existing fence lines and the legal description of the deeded property. Seller and seller's agent make no warranties with regard to the location of the fence lines in relationship to the deeded property lines, nor does the Seller make any warranties or representations with regard to the specific acreage contained within the fenced property lines. Seller is selling the property in an "as is" condition, which includes the location of the fences as they exist. Boundaries shown on the accompanying maps are approximate, based on county parcel data. The maps are not to scale. The accuracy of the maps is not guaranteed. Prospective buyers are encouraged to verify fence lines, deeded property lines and acreages using a licensed surveyor at their own expense.



MORE INFO ONLINE:

Timberland Realty 1890 E Main St Falconer, NY 14733 (716) 962-9935 TimberlandRealty.net

