French Gulch Territory 0 Tailings Drive French Gulch, CA 96033 \$25,000 80± Acres Shasta County









French Gulch Territory French Gulch, CA / Shasta County

SUMMARY

Address

0 Tailings Drive

City, State Zip

French Gulch, CA 96033

County

Shasta County

Type

Recreational Land, Hunting Land

Latitude / Longitude

40.683 / -122.629

Acreage

80

Price

\$25,000

Property Website

https://www.landleader.com/property/french-gulch-territory-shasta-california/43033









French Gulch Territory French Gulch, CA / Shasta County

PROPERTY DESCRIPTION

Welcome to this enchanting 80-acre property nestled in the picturesque landscapes of French Gulch, California, just a stone's throw away from the captivating shores of Whiskeytown Lake. This stunning parcel of land offers an idyllic escape into nature, perfect for those seeking tranquility and adventure.

The property boasts breathtaking views of rolling hills, lush meadows, and majestic forests that stretch as far as the eye can see. With a generous expanse of 80 acres, there are endless possibilities for developing your dream retreat or creating an unforgettable recreational haven.

Nature enthusiasts will delight in the abundance of outdoor activities that this area has to offer. Whiskeytown Lake, a mere hop, skip, and jump away, invites you to partake in a myriad of water sports, from kayaking and fishing to swimming and paddleboarding. Surrounding trails beckon hikers and bikers to explore the captivating beauty of the Shasta-Trinity National Forest.


For those seeking a touch of history, French Gulch's rich past as a gold mining town adds an extra layer of charm to the area. The property itself may even hold hidden treasures waiting to be discovered by the intrepid adventurer.

Located just a short drive from Redding, convenience and accessibility are at your fingertips. Whether you are yearning for a peaceful retreat or an outdoor enthusiast seeking a private haven, this 80-acre property near Whiskeytown Lake is a rare gem waiting to be claimed by its next fortunate owner. Embrace the spirit of California's natural beauty and make this enchanting property your own.

Property Highlights:

- Vast 80-acre parcel with ample space
- Scenic views of hills and valleys
- Proximity to Whiskeytown Lake for water activities
- Surrounded by Shasta-Trinity National Forest for outdoor adventures
- Historical charm as a former gold mining town in French Gulch
- Ideal for creating a retreat or recreational haven
- Secluded and peaceful location
- Convenient access to Redding's amenities
- Potential as an investment opportunity
- Abundant wildlife and natural beauty
- Inspiring sunsets over the horizon







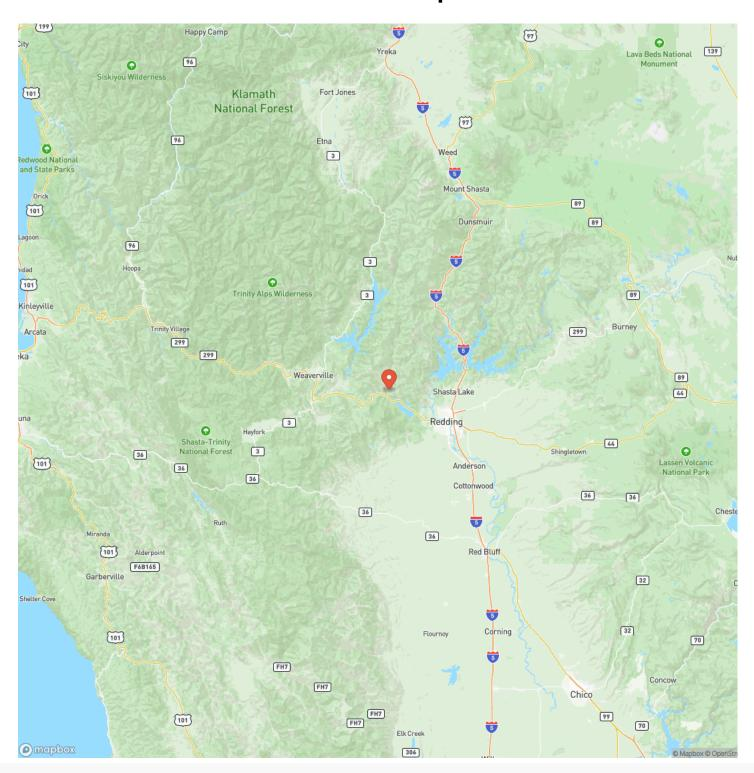
MORE INFO ONLINE:

Locator Map





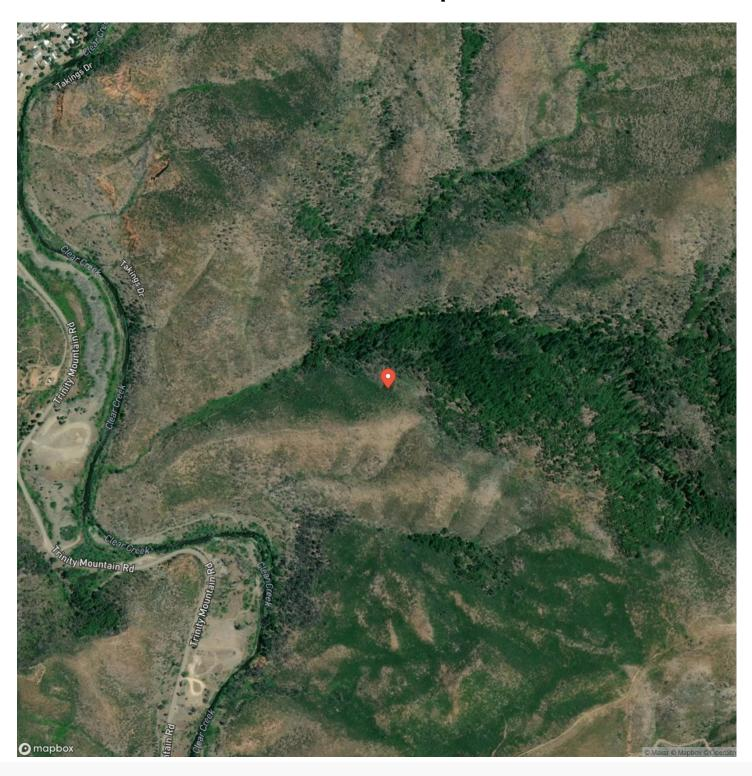
Locator Map





MORE INFO ONLINE:

Satellite Map





French Gulch Territory French Gulch, CA / Shasta County

LISTING REPRESENTATIVE For more information contact:



Representative

Jeremy Pabst

Mobile

(209) 304-7137

Email

jpabstrealltor@gmail.com

Address

City / State / Zip

Vacaville, CA 95688

NOTES		



<u>NOTES</u>	



DISCLAIMERS

Information in this brochure is provided solely for information purposes and does not constitute an offer to sell or advertise real estate outside the states in which broker or agent licensed. The information presented has been obtained from sources deemed to be reliable, but is not guaranteed or warranted by the agent, broker, or the sellers of these properties. This offering is subject to errors, omissions, prior sale, price change, correction or withdrawal from the market without notice. All references to age, square footage, income, expenses, acreage, carrying capacity, and land classification, etc. are approximate. Prospective buyers are chargeable with and expected to conduct their own independent investigation of the information and the property and to rely only on those results. Sellers reserve the right to accept or reject any and all offers without liability to any buyer or cooperating broker.

Maps are provided for illustration purposes only, the accuracy is not warranted. Parcels on interactive maps are not adjusted to match aerial backgrounds. This information is for reference purposes only and is not a legal document. Data maps contain errors. The seller and seller's agent are making known to all potential buyers that there may be variations between the location of the existing fence lines and the legal description of the deeded property. Seller and seller's agent make no warranties with regard to the location of the fence lines in relationship to the deeded property lines, nor does the Seller make any warranties or representations with regard to the specific acreage contained within the fenced property lines. Seller is selling the property in an "as is" condition, which includes the location of the fences as they exist. Boundaries shown on the accompanying maps are approximate, based on county parcel data. The maps are not to scale. The accuracy of the maps is not guaranteed. Prospective buyers are encouraged to verify fence lines, deeded property lines and acreages using a licensed surveyor at their own expense.



California Outdoor Properties, Inc Serving California Vacaville, CA 95688 (707) 455-4444 californiaoutdoorproperties.com

