Wrights Spring 160 Chiloquin, OR 97624

\$200,000 160± Acres Klamath County









#### Wrights Spring 160 Chiloquin, OR / Klamath County

#### **SUMMARY**

City, State Zip

Chiloquin, OR 97624

County

Klamath County

Type

Hunting Land, Ranches, Recreational Land

Latitude / Longitude

42.577636 / -121.866126

Taxes (Annually)

454

Acreage

160

Price

\$200,000

#### **Property Website**

https://www.landleader.com/property/wrights-spring-160-klamathoregon/42584









#### **PROPERTY DESCRIPTION**

Mostly level 160 acres in Klamath County, Oregon. Completely surrounded by National Forest land this property is private and recreational opportunities seem endless. The diverse forest offers a variety of trees including Aspen, Pine, Cedar, Douglas Fir and Cottonwoods. Wrights Spring is located on the property and two large meadows offer amazing views. If cell coverage is important, your are in luck at this location. A variety of wildlife are known to frequent the property.









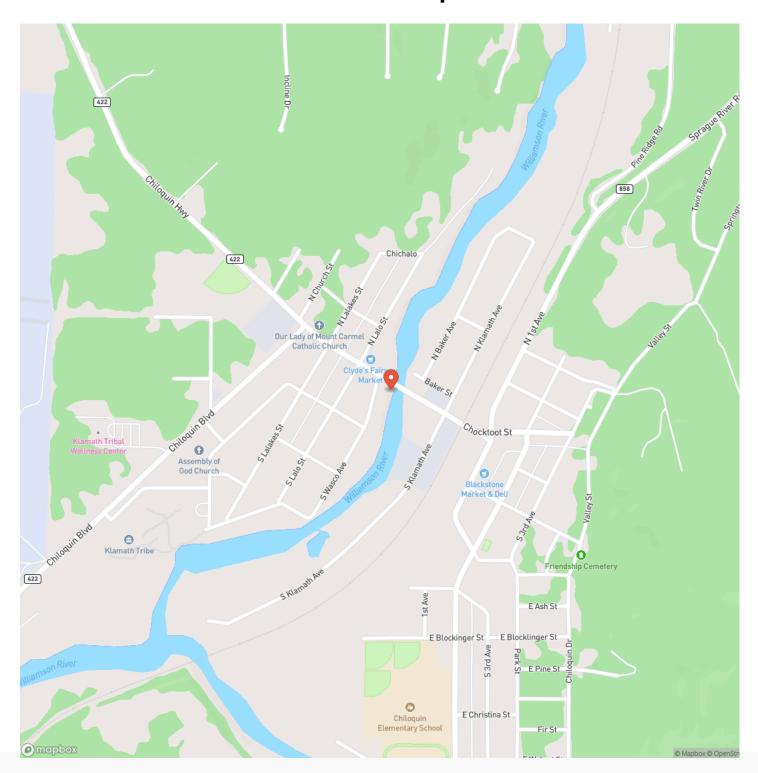






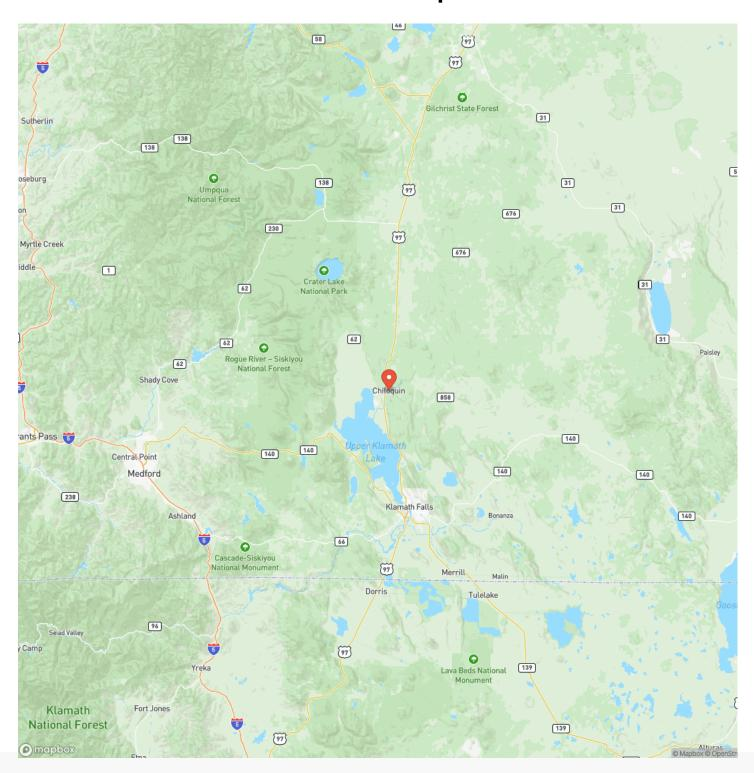


## **Locator Map**



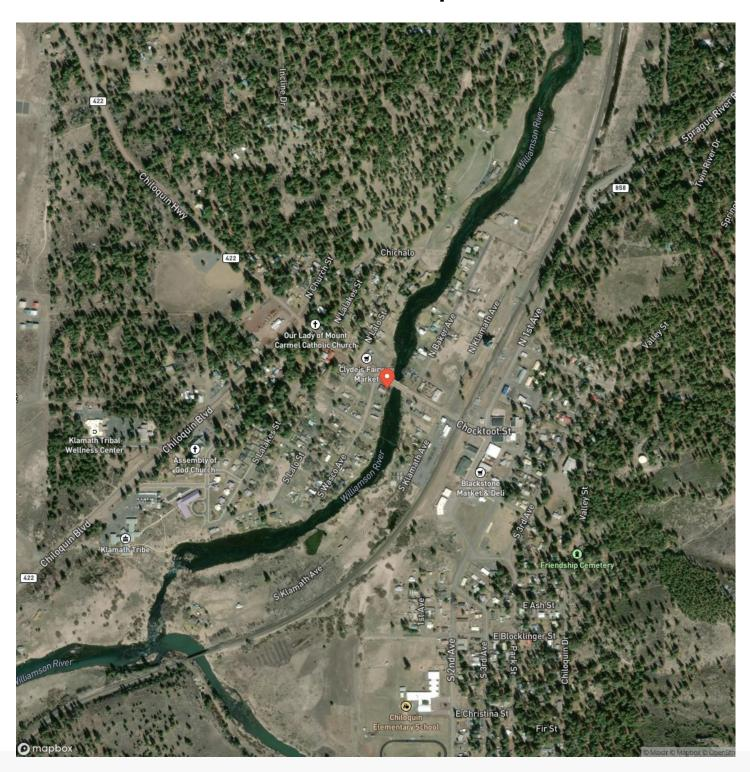


## **Locator Map**





# **Satellite Map**





# LISTING REPRESENTATIVE For more information contact:



#### Representative

Robert Freeman

#### Mobile

(541) 840-8821

#### **Email**

robert@homefarmranchgroup.com

#### **Address**

3811 Crater Lake Hwy, Suite B

City / State / Zip

Medford, OR 97504

NOTES		



NOTES	



#### **DISCLAIMERS**

Information in this brochure is provided solely for information purposes and does not constitute an offer to sell or advertise real estate outside the states in which broker or agent licensed. The information presented has been obtained from sources deemed to be reliable, but is not guaranteed or warranted by the agent, broker, or the sellers of these properties. This offering is subject to errors, omissions, prior sale, price change, correction or withdrawal from the market without notice. All references to age, square footage, income, expenses, acreage, carrying capacity, and land classification, etc. are approximate. Prospective buyers are chargeable with and expected to conduct their own independent investigation of the information and the property and to rely only on those results. Sellers reserve the right to accept or reject any and all offers without liability to any buyer or cooperating broker.

Maps are provided for illustration purposes only, the accuracy is not warranted. Parcels on interactive maps are not adjusted to match aerial backgrounds. This information is for reference purposes only and is not a legal document. Data maps contain errors. The seller and seller's agent are making known to all potential buyers that there may be variations between the location of the existing fence lines and the legal description of the deeded property. Seller and seller's agent make no warranties with regard to the location of the fence lines in relationship to the deeded property lines, nor does the Seller make any warranties or representations with regard to the specific acreage contained within the fenced property lines. Seller is selling the property in an "as is" condition, which includes the location of the fences as they exist. Boundaries shown on the accompanying maps are approximate, based on county parcel data. The maps are not to scale. The accuracy of the maps is not guaranteed. Prospective buyers are encouraged to verify fence lines, deeded property lines and acreages using a licensed surveyor at their own expense.



Land and Wildlife LLC
Serving Oregon, Washington, and Idaho
Medford, OR 97504
(866) 559-3478
https://www.landleader.com/brokerage/land-and-wildlife-llc

