Mount Hersey Vista 741 CR 4200 Western Grove, AR 72685 \$55,000 12± Acres Newton County









Mount Hersey Vista Western Grove, AR / Newton County

SUMMARY

Address

741 CR 4200

City, State Zip

Western Grove, AR 72685

County

Newton County

Type

Hunting Land, Recreational Land

Latitude / Longitude

36.041 / -93.0021

Acreage

12

Price

\$55,000

Property Website

https://livingthedreamland.com/property/mount-hersey-vistanewton-arkansas/42117/










Mount Hersey Vista Western Grove, AR / Newton County

PROPERTY DESCRIPTION

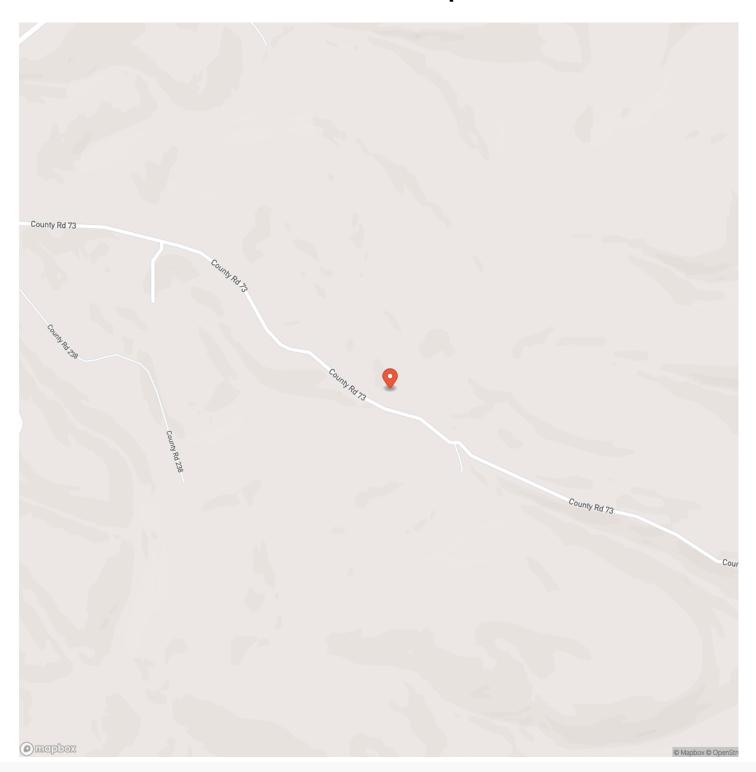
Vista views of Mount Hersey are plenty on this great acreage just outside of Western Grove, AR. Located on a maintained county road, the property is the previous site of a mobile home and they are allowed on the property. The power pole and meter box are currently on the property. It is assumed that since there is no evidence of a well and a rural water line runs down the road, that the previous home site already had a rural water tap in place as well as an existing septic. These two items will need to be verified. This tract sits 1 mile from blactop, 3.5 miles from public land access at the Gene Rush wildlife management area and less than 5 miles from the Mount Hersey public access and Carver public access on the Buffalo river. Come build your river getaway cabin with easy access to amenities in Western Grove Valley Springs and Harrison! e





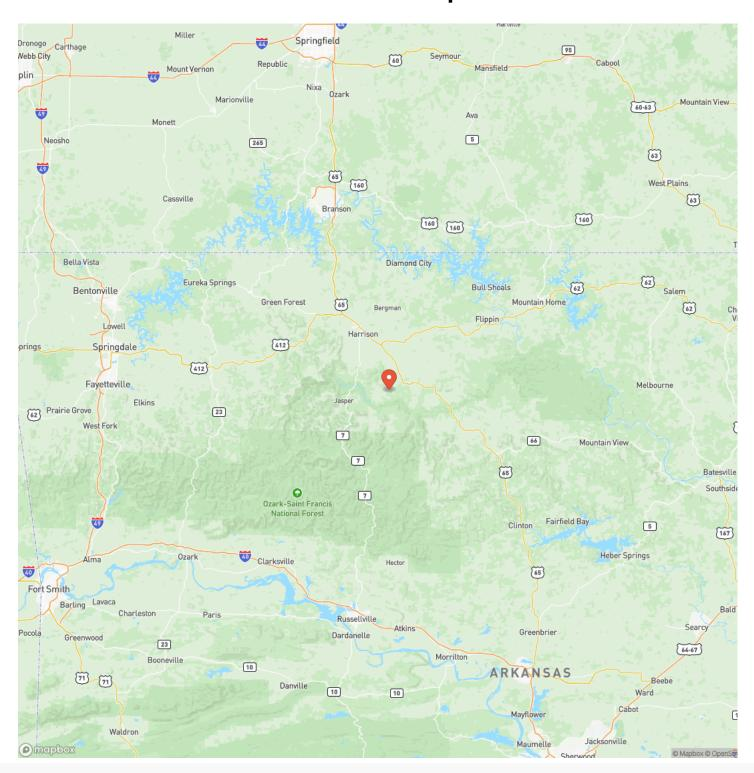


Locator Map





Locator Map





Satellite Map





Mount Hersey Vista Western Grove, AR / Newton County

LISTING REPRESENTATIVE For more information contact:



NIOTEC

Representative

Ryan Harris

Mobile

(405) 990-4889

Office

(405) 990-4889

Email

ryanharris@livingthedreamland.com

Address

City / State / Zip

Rogers, AR 72756

NOTES		



<u>NOTES</u>	



DISCLAIMERS

Information in this brochure is provided solely for information purposes and does not constitute an offer to sell or advertise real estate outside the states in which broker or agent licensed. The information presented has been obtained from sources deemed to be reliable, is not guaranteed or warranted by the agent, broker, or the sellers of these properties. This offering is subject to errors, omissions, prior sale, price change, correction or withdrawal from the market without notice. All references to age, square footage, income, expenses, acreage, carrying capacity, and land classification, etc. are approximate. Prospective buyers are chargeable with and expected to conduct their own independent investigation of the information and the property and to rely only on those results. Sellers reserve the right to acc or reject any and all offers without liability to any buyer or cooperating broker.

Maps are provided for illustration purposes only, the accuracy is not warranted. Parcels on interactive maps are not adjusted to match as backgrounds. This information is for reference purposes only and is not a legal document. Data maps contain errors. The seller and selle agent are making known to all potential buyers that there may be variations between the location of the existing fence lines and the lega description of the deeded property. Seller and seller's agent make no warranties with regard to the location of the fence lines in relations to the deeded property lines, nor does the Seller make any warranties or representations with regard to the specific acreage contained within the fenced property lines. Seller is selling the property in an "as is" condition, which includes the location of the fences as they exis Boundaries shown on the accompanying maps are approximate, based on county parcel data. The maps are not to scale. The accuracy o the maps is not guaranteed. Prospective buyers are encouraged to verify fence lines, deeded property lines and acreages using a license surveyor at their own expense.



Living The Dream Outdoor Properties 515 S. Franklin St Cuba, MO 65453 (855) 289-3478 https://livingthedreamland.com/

