Whitetail Ridge M4L7-1 Bragg Road Plymouth, ME 04969

\$299,000 210± Acres Penobscot County







Whitetail Ridge Plymouth, ME / Penobscot County

SUMMARY

Address

M4L7-1 Bragg Road

City, State Zip

Plymouth, ME 04969

County

Penobscot County

Турє

Hunting Land, Recreational Land, Residential Property

Latitude / Longitude

44.750702 / -69.272679

Taxes (Annually)

1564

Dwelling Square Feet

240

Acreage

210

Price

\$299,000

Property Website

https://www.landleader.com/property/whitetail-ridge-penobscot-maine/41379/









Whitetail Ridge Plymouth, ME / Penobscot County

PROPERTY DESCRIPTION

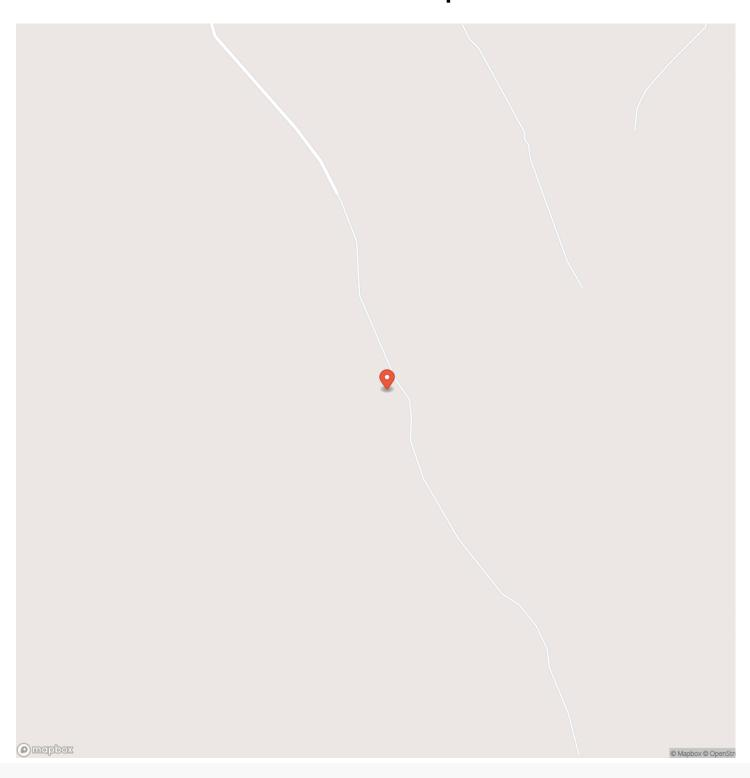
Welcome to the enchanting 210-acre woodlot nestled on the border of Plymouth and Detroit, Maine, a haven meticulously managed for white-tailed deer. As you step onto the forest floor, you'll immediately sense the harmony between nature and the bountiful wildlife that this place home. The woodlot unveils a tapestry of diversity, starting with an orchard of productive apple trees which lure deer and other wildlife from the surrounding forest. Their fragrant blossoms lure wildlife providing a delectable feast for deer, their crisp apples a source nourishment during the autumn months. As you enter through locked gates, a chorus of towering oaks and majestic pines greets your exwith the whispering melodies of rustling leaves. These grand arboreal guardians create a rich canopy, casting dappled sunlight upon the forest floor and forming a tranquil sanctuary for the wildlife that flourishes within. Amidst the dense foliage, an occasional moose tiptoe through the underbrush, their impressive antlers seemingly reaching for the heavens. Their gentle presence adds an air of majesty to the woodlot, their massive frames blending seamlessly into the landscape. As the day mellows into dusk, the white-tailed deer emerge from their hidden retreats, cautiously stepping into the open meadows and sun-dappled clearings. Their sleek forms move with elegance, guic by instinct, as they graze upon the tender grasses that carpet the forest floor. Beneath the protective canopy, a symphony of wildlife unfolds. Bears amble through the woodlot, while the elusive bobcat prowls silently. Red and grey foxes engage in playful games of chase Coyotes, with their haunting howls, serenade the moonlit nights, while fishers slink through the shadows, stealthy and resourceful. Near babbling brook that dances its way through mossy rocks, and a beaver pond rest in the cozy 12 by 24 cabin in a small clearing. All this jus miles from I-95.





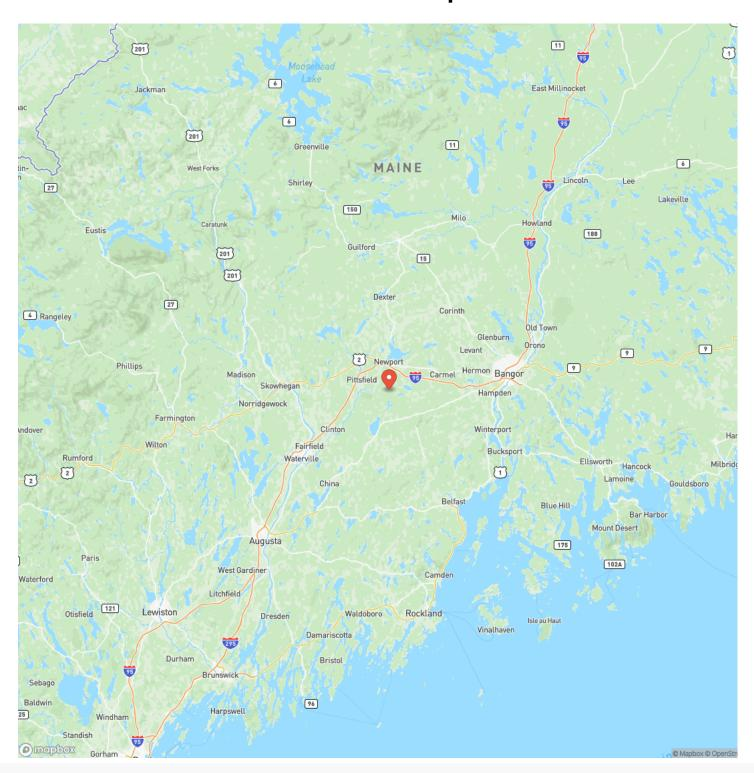


Locator Map






Locator Map





Satellite Map





Whitetail Ridge Plymouth, ME / Penobscot County

LISTING REPRESENTATIVE For more information contact:



Representative

Mark Leathers

Mobile

(207) 356-4388

Email

mark@maineoutdoorproperties.net

Address

458 Main Street

City / State / Zip

Bangor, ME 04401

<u>NOTES</u>		



NOTES	



DISCLAIMERS

Information in this brochure is provided solely for information purposes and does not constitute an offer to sell or advertise real estate outside the states in which broker or agent licensed. The information presented has been obtained from sources deemed to be reliable, is not guaranteed or warranted by the agent, broker, or the sellers of these properties. This offering is subject to errors, omissions, prior sale, price change, correction or withdrawal from the market without notice. All references to age, square footage, income, expenses, acreage, carrying capacity, and land classification, etc. are approximate. Prospective buyers are chargeable with and expected to conduct their own independent investigation of the information and the property and to rely only on those results. Sellers reserve the right to acc or reject any and all offers without liability to any buyer or cooperating broker.

Maps are provided for illustration purposes only, the accuracy is not warranted. Parcels on interactive maps are not adjusted to match at backgrounds. This information is for reference purposes only and is not a legal document. Data maps contain errors. The seller and selle agent are making known to all potential buyers that there may be variations between the location of the existing fence lines and the lega description of the deeded property. Seller and seller's agent make no warranties with regard to the location of the fence lines in relations to the deeded property lines, nor does the Seller make any warranties or representations with regard to the specific acreage contained within the fenced property lines. Seller is selling the property in an "as is" condition, which includes the location of the fences as they exis Boundaries shown on the accompanying maps are approximate, based on county parcel data. The maps are not to scale. The accuracy of the maps is not guaranteed. Prospective buyers are encouraged to verify fence lines, deeded property lines and acreages using a license surveyor at their own expense.



Maine Outdoor Properties Team at Realty of Maine
458 Main St
Bangor, ME 04401
(207) 852-7577
MaineOutdoorProperties.net

