U.P. Michigan Wooded 40 Acres 50111417 40 Acres Off Snowmobile Trail 133 Mohawk, MI 49950

\$78,800 40± Acres Keweenaw County









### **SUMMARY**

#### **Address**

40 Acres Off Snowmobile Trail 133

## City, State Zip

Mohawk, MI 49950

## County

**Keweenaw County** 

#### Type

Hunting Land, Recreational Land, Undeveloped Land, Timberland

### Latitude / Longitude

47.256536 / -88.256775

### Acreage

40

### Price

\$78,800

## **Property Website**

https://www.landleader.com/property/u-p-michigan-wooded-40-acres-50111417-keweenaw-michigan/41240









MORE INFO ONLINE:

greatlakesandland.com

### **PROPERTY DESCRIPTION**

MICHIGAN WOODED 40-ACRE PARCEL FOR SALE! This property is located in Sherman Township, in the Keweenaw County in the Upper Peninsula of Michigan – a Township along the Keweenaw Bay's western shore - Near Lake Superior's Hermit Bay. The property is located a few miles north of the once booming Historic Mining Village of Gay. This area was organized in 1898 when the Mohawk Mining Company built a stamping mill on the nearby shore of Lake Superior. It was followed by the building of a second stamping mill built by the Wolverine Mining Company. A Smelter here heated ore to extract copper, which was then stamped into copper ingots. A post office opened in 1904, named for Joseph E. Gay, long associated with mining in the area. Three distinctive tourist Landmarks in the area are the Gay School House, The Mohawk Stamp Mill ruins, and the 256 foot-high Gay Smoke Stack – which is used as a navigational aid... and a fourth, the Popular Gay Bar which was once the home of the Stamping Mill Superintendent. It opened in the 1930's after the mines, the mills and smelter closed and Prohibition was repealed. The parcel has a small tributary of the Tobacco River flowing through its western side. The Tobacco River is 14 miles long. It rises at the outlet of Thayer Lake and flows east, then south to Lake Superior, which it joins near the Village of Gay. The River is a stocked Brook Trout Stream. Lake Superior is the largest fresh water lake in the world! It offers some excellent fishing for black crappie, jumbo perch, northern pike, rock bass, smallmouth bass, tiger muskie and walleye and it offers good Coho salmon and Rainbow trout catches. About 31 Acres of the property consists of Woody Wetlands – Woody Wetlands usually have trees such as tamarack, cedar, or balsam fir; a hardwood swamp usually has trees such as red maple, black ash, American elm, or balsam poplar; and shrub swamps usually have shrubs such as tag alder, willows, or red osier dogwood







# **Locator Map**

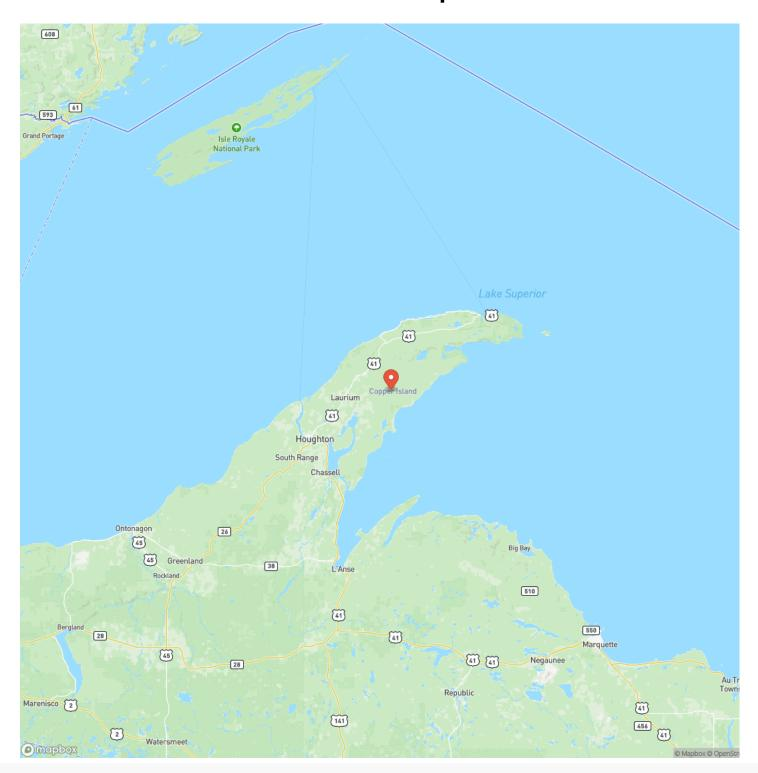




**MORE INFO ONLINE:** 

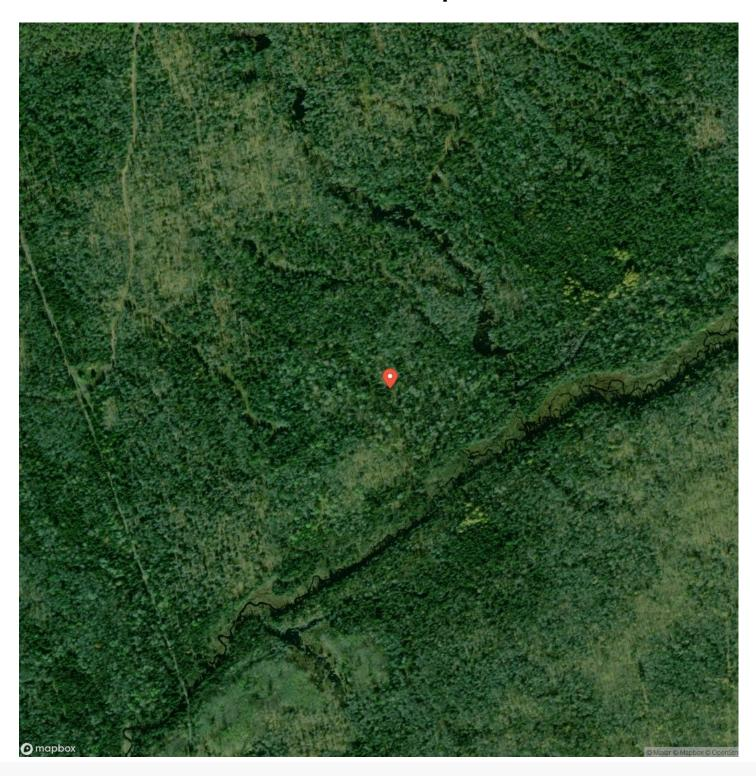
great lakes and land. com

# **Locator Map**





# **Satellite Map**






MORE INFO ONLINE:

great lakes and land. com

# LISTING REPRESENTATIVE For more information contact:



## Representative

Timothy Keohane

### Mobile

(906) 250-4743

### Office

(906) 228-9312

#### **Email**

tk@greatlakesandland.com

### Address

856 West Washington Street

# City / State / Zip

Marquette, MI 49855

NOTES		



<u>NOTES</u>



### **DISCLAIMERS**

Information in this brochure is provided solely for information purposes and does not constitute an offer to sell or advertise real estate outside the states in which broker or agent licensed. The information presented has been obtained from sources deemed to be reliable, but is not guaranteed or warranted by the agent, broker, or the sellers of these properties. This offering is subject to errors, omissions, prior sale, price change, correction or withdrawal from the market without notice. All references to age, square footage, income, expenses, acreage, carrying capacity, and land classification, etc. are approximate. Prospective buyers are chargeable with and expected to conduct their own independent investigation of the information and the property and to rely only on those results. Sellers reserve the right to accept or reject any and all offers without liability to any buyer or cooperating broker.

Maps are provided for illustration purposes only, the accuracy is not warranted. Parcels on interactive maps are not adjusted to match aerial backgrounds. This information is for reference purposes only and is not a legal document. Data maps contain errors. The seller and seller's agent are making known to all potential buyers that there may be variations between the location of the existing fence lines and the legal description of the deeded property. Seller and seller's agent make no warranties with regard to the location of the fence lines in relationship to the deeded property lines, nor does the Seller make any warranties or representations with regard to the specific acreage contained within the fenced property lines. Seller is selling the property in an "as is" condition, which includes the location of the fences as they exist. Boundaries shown on the accompanying maps are approximate, based on county parcel data. The maps are not to scale. The accuracy of the maps is not guaranteed. Prospective buyers are encouraged to verify fence lines, deeded property lines and acreages using a licensed surveyor at their own expense.



Great Lakes & Land Real Estate Co, Inc 856 West Washington Marquette, MI 49855 (906) 228-9312 greatlakesandland.com

