Mark Twain Home and Acreage 12513 Bell Road Roby, MO 65557 \$350,000 12± Acres Texas County









SUMMARY

Address

12513 Bell Road

City, State Zip

Roby, MO 65557

County

Texas County

Type

Farms, Hunting Land, Recreational Land, Residential Property

Latitude / Longitude

37.505287 / -92.097899

Dwelling Square Feet

3200

Bedrooms / Bathrooms

4/2.5

Acreage

12

Price

\$350,000

Property Website

https://living the dream land.com/property/mark-twain-home-and-acreage-texas-missouri/40987/









PROPERTY DESCRIPTION

Welcome to this stunning property nestled in Texas County. Spanning across 12 acres, this picturesque land offers a remarkable opportu for those seeking a serene and private lifestyle. At the heart of this property lies a beautiful 3200 square foot house, featuring a well-designed layout that encompasses both comfort and style. Boasting four bedrooms and two and a half baths, this home provides ample space for families or guests. The open floor plan seamlessly connects the living areas, promoting a warm and inviting environment for entertaining friends and loved ones. This property is a nature lover's dream, with its proximity to the magnificent Mark Twain National Forest. You'll have endless opportunities to explore its trails, partake in outdoor activities, or simply immerse yourself in the tranquil surroundings. For outdoor enthusiasts, this property offers great hunting opportunities, thanks to its abundant wildlife. Whether you enj deer hunting or prefer smaller game, you'll find this location to be an ideal haven for pursuing your passion. In addition to its recreationa aspects, this property presents the potential for a hobby farm. With a mix of open pasture and wooded areas, you can cultivate your owr garden, raise livestock, or engage in various agricultural pursuits, transforming your property into a self-sustaining oasis. Imagine waking each day to the gentle rustle of leaves, breathing in the crisp country air, and reveling in the picturesque views that surround you.









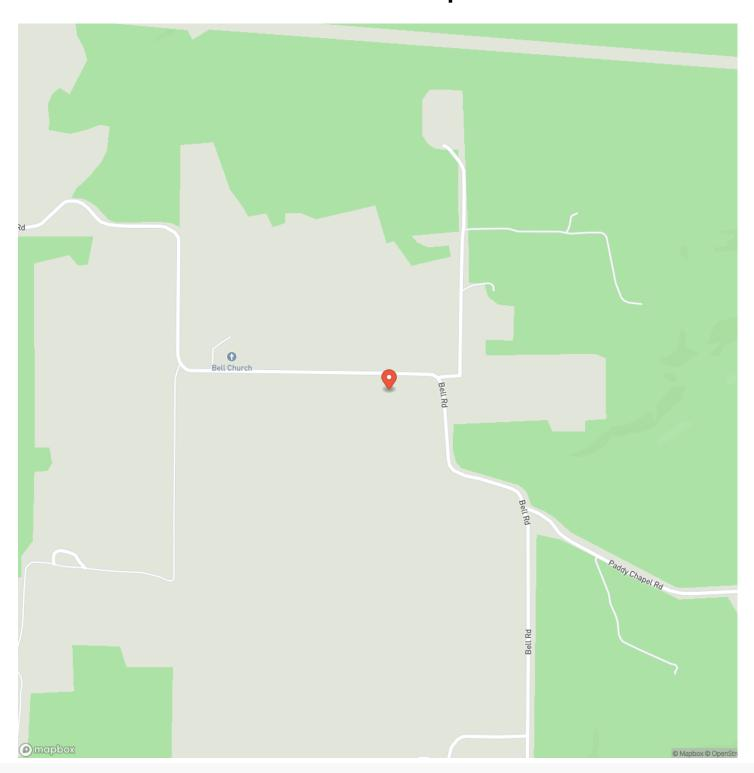






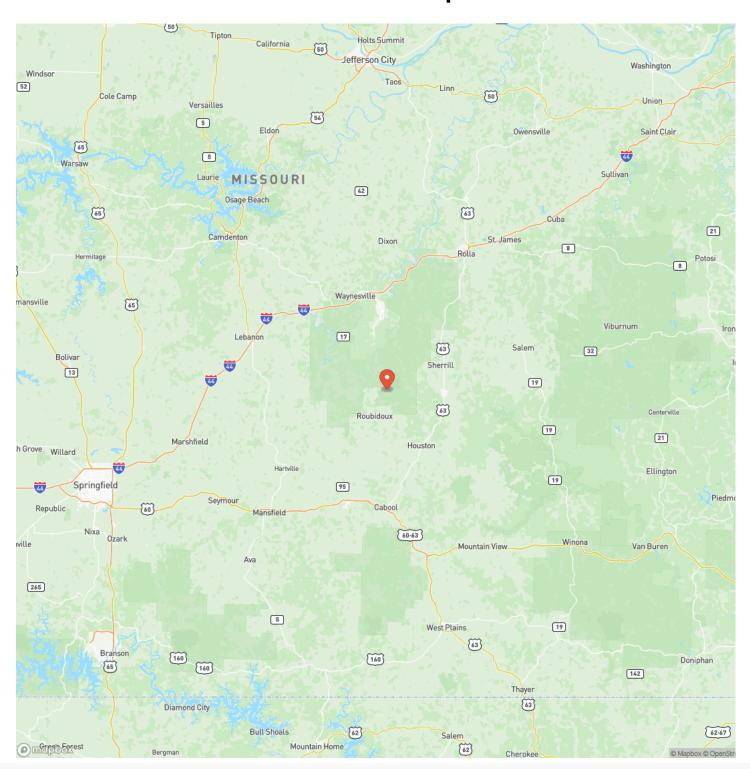


Locator Map






Locator Map





Satellite Map





LISTING REPRESENTATIVE For more information contact:



Representative

Jeff Browning

Mobile

(417) 260-5176

Office

(855) 289-3478

Email

jwbrowning92@gmail.com

Address

26435 Sandbar Lane

City / State / Zip

Laquey, MO 65534

<u>NOTES</u>			



<u>NOTES</u>	



DISCLAIMERS

Information in this brochure is provided solely for information purposes and does not constitute an offer to sell or advertise real estate outside the states in which broker or agent licensed. The information presented has been obtained from sources deemed to be reliable, is not guaranteed or warranted by the agent, broker, or the sellers of these properties. This offering is subject to errors, omissions, prior sale, price change, correction or withdrawal from the market without notice. All references to age, square footage, income, expenses, acreage, carrying capacity, and land classification, etc. are approximate. Prospective buyers are chargeable with and expected to conduct their own independent investigation of the information and the property and to rely only on those results. Sellers reserve the right to acc or reject any and all offers without liability to any buyer or cooperating broker.

Maps are provided for illustration purposes only, the accuracy is not warranted. Parcels on interactive maps are not adjusted to match as backgrounds. This information is for reference purposes only and is not a legal document. Data maps contain errors. The seller and selle agent are making known to all potential buyers that there may be variations between the location of the existing fence lines and the lega description of the deeded property. Seller and seller's agent make no warranties with regard to the location of the fence lines in relations to the deeded property lines, nor does the Seller make any warranties or representations with regard to the specific acreage contained within the fenced property lines. Seller is selling the property in an "as is" condition, which includes the location of the fences as they exis Boundaries shown on the accompanying maps are approximate, based on county parcel data. The maps are not to scale. The accuracy o the maps is not guaranteed. Prospective buyers are encouraged to verify fence lines, deeded property lines and acreages using a license surveyor at their own expense.



Living The Dream Outdoor Properties 515 S. Franklin St Cuba, MO 65453 (855) 289-3478 https://livingthedreamland.com/

