Horseshoe Ranch 3798 County Road 91 Lookout, CA 96054 \$710,000 156± Acres Modoc County









### **SUMMARY**

**Address** 

3798 County Road 91

City, State Zip

Lookout, CA 96054

County

Modoc County

Type

Ranches, Horse Property, Residential Property, Single Family

Latitude / Longitude

41.231662 / -121.133516

**Dwelling Square Feet** 

1200

**Bedrooms / Bathrooms** 

3/1

Acreage

156

Price

\$710,000

**Property Website** 

https://www.landleader.com/property/horseshoe-ranch-modoc-california/40991









### **PROPERTY DESCRIPTION**

As the river runs through this 156-acre ranch in southwest Modoc county, you will find beautiful views of Mt. Shasta and the surrounding valley. Along the Pit River, lies a unique horseshoe shaped waterfowl habitat. Naturally holding water year-round, creating a perfect wildlife sanctuary. Nearly 80 acres under production and 34 acres irrigated pasture. Two pumps draw from the pit river to supply water to the irrigation system. The ranch is fully fenced and cross fenced, set up with corrals to handle a small cattle operation. The comfortable three-bedroom, one bath home, sits on a bluff overlooking the entire landscape of the ranch and the Pit River. Open floor plan with covered front porch. 36 x 48 metal barn with 4 stalls, open area for hay, equipment and storage. Enclosed 12 x 24 bonus room with wet bar, perfect for a relaxing beverage and snacks at the end of the day. 36 x 60 Pole barn used for hay storage with room for equipment.

### Property Highlights:

- Owner has put up an average of 2500 bales per cutting through the years. Up to 3 cuttings per year.
- There are two variable drive pumps in the river. 25HP and 15HP, each delivering water into a new underground mainline system providing water for one center pivot, 2 wheel-lines and flood irrigation. The entire system is less than 3 years old.
- Water rights out of Pit River and Roberts Reservoir. The overflow from the reservoir runs through the ranch, creating stock water for the irrigated pasture area.
- Currently grazing 20 head for the summer grazing season.
- Additional fenced dry land pasture for horses.
- The 1200sf home has been recently updated with laminate flooring, granite counters and new wood stove on rock hearth. New exterior paint.
- Amazing recreational opportunities, including fishing, waterfowl hunting, upland bird hunting and horseback riding.
- Large deer herd, bald eagles, hawks, fox, bear and more.
- · Roberts Reservoir has a boat launch area, for more fishing or just relaxing on the lake enjoying the scenery.







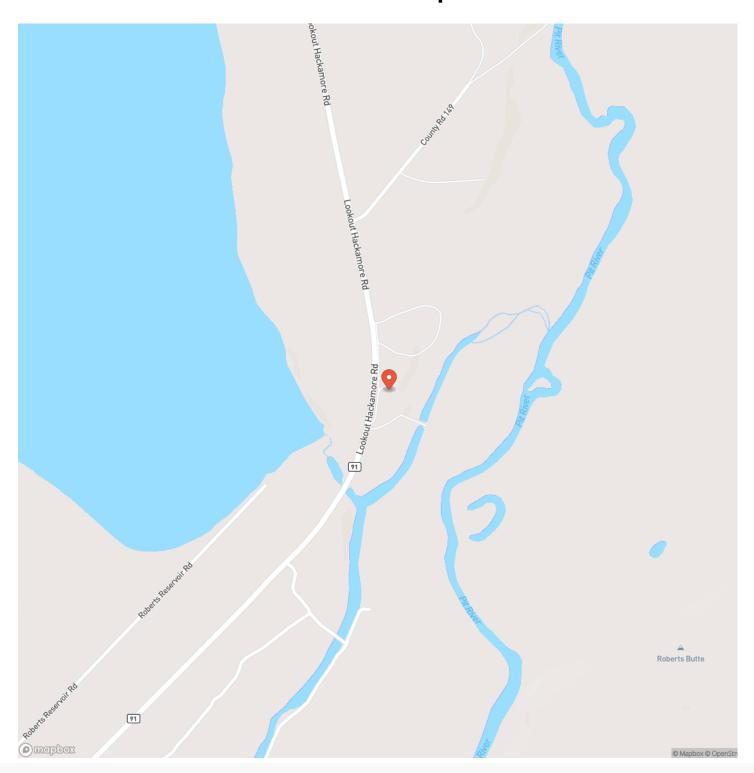








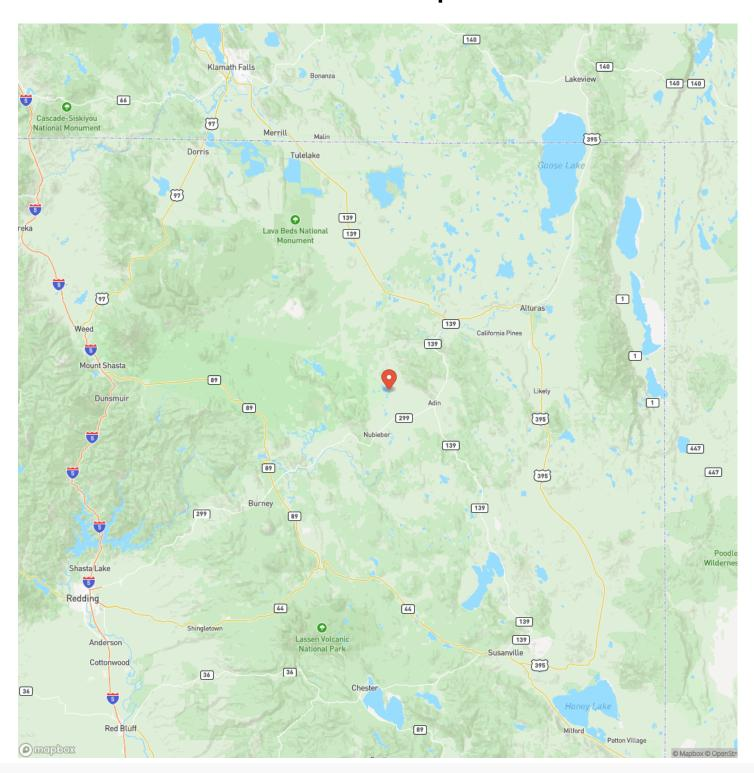
# **Locator Map**





# **MORE INFO ONLINE:**


# **Locator Map**





# **MORE INFO ONLINE:**

# **Satellite Map**





# LISTING REPRESENTATIVE For more information contact:



## Representative

Donna Utterback

### Mobile

(530) 336-6869

### **Email**

fallriverproperties@frontiernet.net

### **Address**

43603 HWY 299

### City / State / Zip

Fall River Mills, CA 96028

NOTES			



<u>NOTES</u>	



### **DISCLAIMERS**

Information in this brochure is provided solely for information purposes and does not constitute an offer to sell or advertise real estate outside the states in which broker or agent licensed. The information presented has been obtained from sources deemed to be reliable, but is not guaranteed or warranted by the agent, broker, or the sellers of these properties. This offering is subject to errors, omissions, prior sale, price change, correction or withdrawal from the market without notice. All references to age, square footage, income, expenses, acreage, carrying capacity, and land classification, etc. are approximate. Prospective buyers are chargeable with and expected to conduct their own independent investigation of the information and the property and to rely only on those results. Sellers reserve the right to accept or reject any and all offers without liability to any buyer or cooperating broker.

Maps are provided for illustration purposes only, the accuracy is not warranted. Parcels on interactive maps are not adjusted to match aerial backgrounds. This information is for reference purposes only and is not a legal document. Data maps contain errors. The seller and seller's agent are making known to all potential buyers that there may be variations between the location of the existing fence lines and the legal description of the deeded property. Seller and seller's agent make no warranties with regard to the location of the fence lines in relationship to the deeded property lines, nor does the Seller make any warranties or representations with regard to the specific acreage contained within the fenced property lines. Seller is selling the property in an "as is" condition, which includes the location of the fences as they exist. Boundaries shown on the accompanying maps are approximate, based on county parcel data. The maps are not to scale. The accuracy of the maps is not guaranteed. Prospective buyers are encouraged to verify fence lines, deeded property lines and acreages using a licensed surveyor at their own expense.



California Outdoor Properties, Inc Serving California Vacaville, CA 95688 (707) 455-4444 californiaoutdoorproperties.com

