Arcadia Log Home 606 S Main Street Arcadia, MO 63621 **\$199,900** 0.500± Acres Iron County



MORE INFO ONLINE:



Arcadia Log Home Arcadia, MO / Iron County

SUMMARY

Address 606 S Main Street

City, State Zip Arcadia, MO 63621

County Iron County

Type Recreational Land, Residential Property

Latitude / Longitude 37.5795 / -90.6314

Taxes (Annually) 689

Dwelling Square Feet 841

Bedrooms / Bathrooms 3 / 2

Acreage 0.500

Price \$199,900

Property Website

https://livingthedreamland.com/property/arcadia-log-home-iron-missouri/40685/









MORE INFO ONLINE:

PROPERTY DESCRIPTION

Beautiful log cabin located in Arcadia Valley, offering a serene country living experience near the scenic Black River. This peaceful retreat is just minutes away from town and essential amenities. The lot backs up to a small creek, where artifacts from the Civil War have been discovered, adding to its historical charm. It could serve as a fantastic weekend hangout or be listed as an Airbnb. The cabin was refurbished in <u>2013-2014</u> and boasts custom log finishes. It features a spacious one-car attached garage and a jact tub in the master bath. Safety is ensured with a reliable alarm system equipped with bed shakers, three unified commercial cameras, and other security equipment.



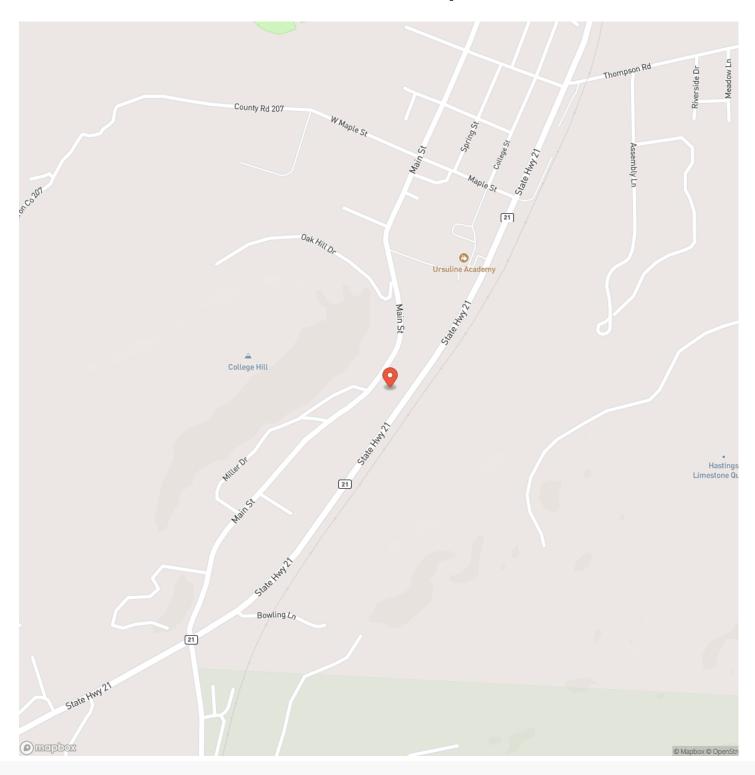
MORE INFO ONLINE:



MORE INFO ONLINE:



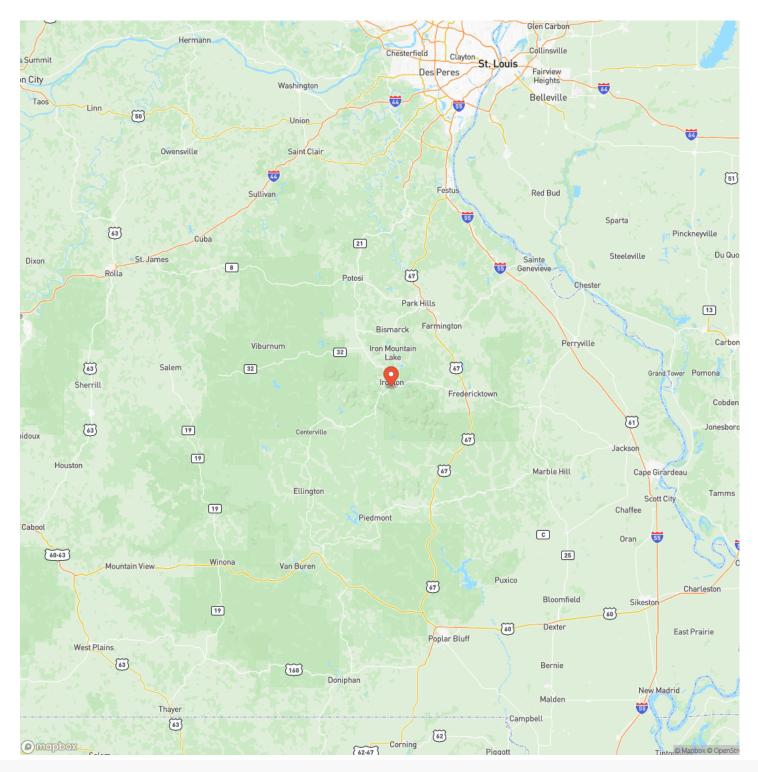
Locator Map





MORE INFO ONLINE:

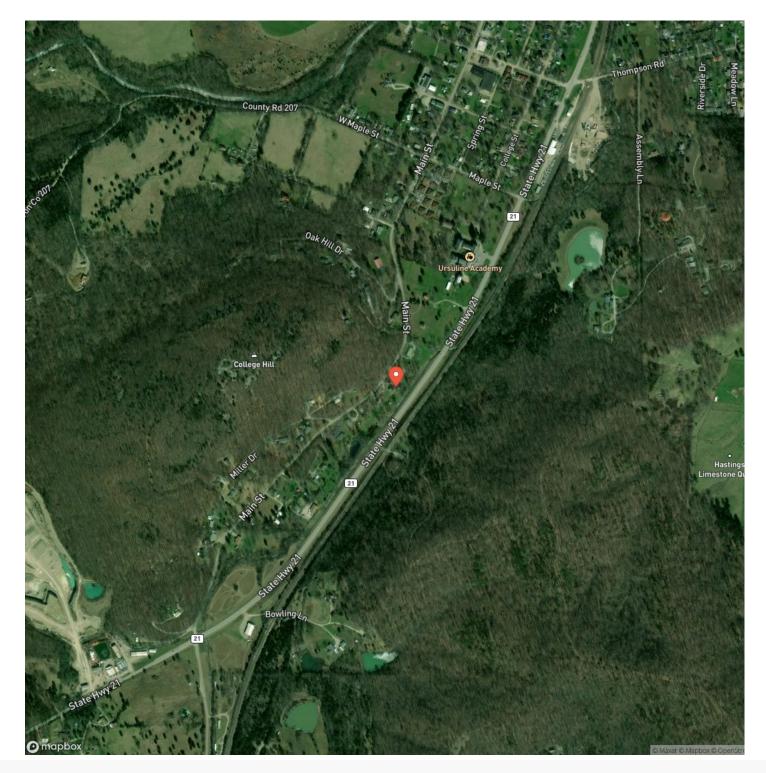
Locator Map



MORE INFO ONLINE:



Satellite Map





MORE INFO ONLINE:

LISTING REPRESENTATIVE For more information contact:



Representative Hunter Hindman

Mobile (636) 373-1509

Email hunterh09@yahoo.com

Address 100 Chesterfield Parkway

City / State / Zip Chesterfield, MO 63005

<u>NOTES</u>



MORE INFO ONLINE:

NOTES	



MORE INFO ONLINE:

DISCLAIMERS

Information in this brochure is provided solely for information purposes and does not constitute an offer to sell or advertise real estate outside the states in which broker or agent licensed. The information presented has been obtained from sources deemed to be reliable, is not guaranteed or warranted by the agent, broker, or the sellers of these properties. This offering is subject to errors, omissions, prior sale, price change, correction or withdrawal from the market without notice. All references to age, square footage, income, expenses, acreage, carrying capacity, and land classification, etc. are approximate. Prospective buyers are chargeable with and expected to conduct their own independent investigation of the information and the property and to rely only on those results. Sellers reserve the right to acc or reject any and all offers without liability to any buyer or cooperating broker.

Maps are provided for illustration purposes only, the accuracy is not warranted. Parcels on interactive maps are not adjusted to match at backgrounds. This information is for reference purposes only and is not a legal document. Data maps contain errors. The seller and selle agent are making known to all potential buyers that there may be variations between the location of the existing fence lines and the lega description of the deeded property. Seller and seller's agent make no warranties with regard to the location of the fence lines in relations to the deeded property lines, nor does the Seller make any warranties or representations with regard to the specific acreage contained within the fenced property lines. Seller is selling the property in an "as is" condition, which includes the location of the fences as they exis Boundaries shown on the accompanying maps are approximate, based on county parcel data. The maps are not to scale. The accuracy o the maps is not guaranteed. Prospective buyers are encouraged to verify fence lines, deeded property lines and acreages using a license surveyor at their own expense.



MORE INFO ONLINE:

Living The Dream Outdoor Properties 515 S. Franklin St Cuba, MO 65453 (855) 289-3478 https://livingthedreamland.com/



MORE INFO ONLINE: