Frog Pond Farm 6590 Warehill Rd Santa Rosa, CA 95404

\$1,599,000 8.700± Acres Sonoma County









SUMMARY

Address

6590 Warehill Rd

City, State Zip

Santa Rosa, CA 95404

County

Sonoma County

Type

Single Family

Latitude / Longitude

38.388309 / -122.620658

Dwelling Square Feet

3396

Bedrooms / Bathrooms

5/3.5

Acreage

8.700

Price

\$1,599,000

Property Website

https://www.landleader.com/property/frog-pond-farm-sonoma-california/40548









PROPERTY DESCRIPTION

Incredible Bennett Valley 8.7-acre country estate offers a house and granny unit located in one of the most beautiful unique breath-taking appellations in Sonoma County. This country estate is located near the end a peaceful paved road directly off of Sonoma Mountain Road. Surrounding properties include vineyards, homes, ranches, equestrian facilities, and nature preserves.

Approximately 10 minutes to Sonoma Mountain regional park, 15 minutes to gourmet dining in Glen Ellen, 15 minutes to Sonoma State University, and close to many r local attractions. Less than 2 hours from San Francisco International Airport and less than 40 minutes to Sonoma County Airport.

Property Highlights:

- 8.7 acres +/-
- Main House
- Granny Unit
- Solar
- Well









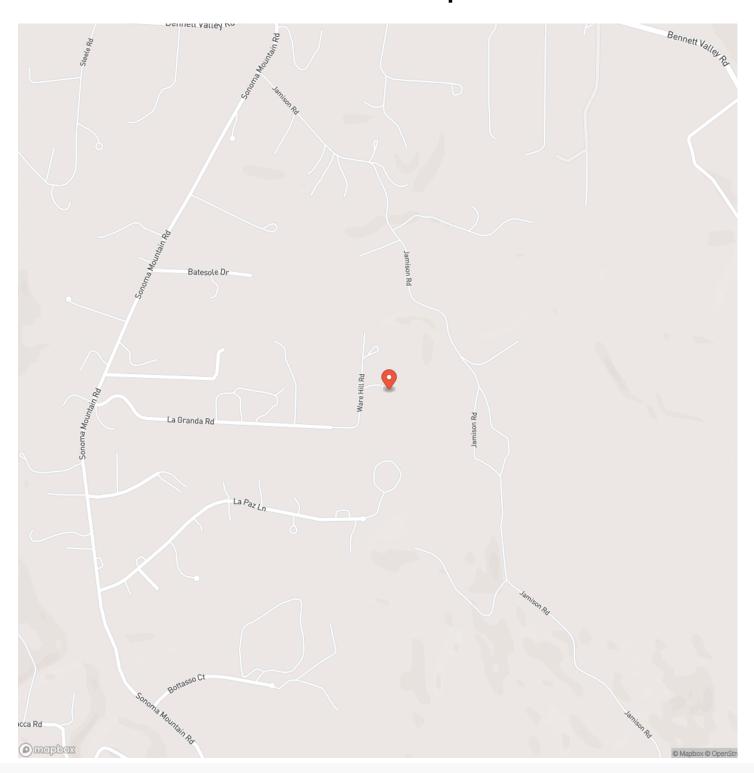








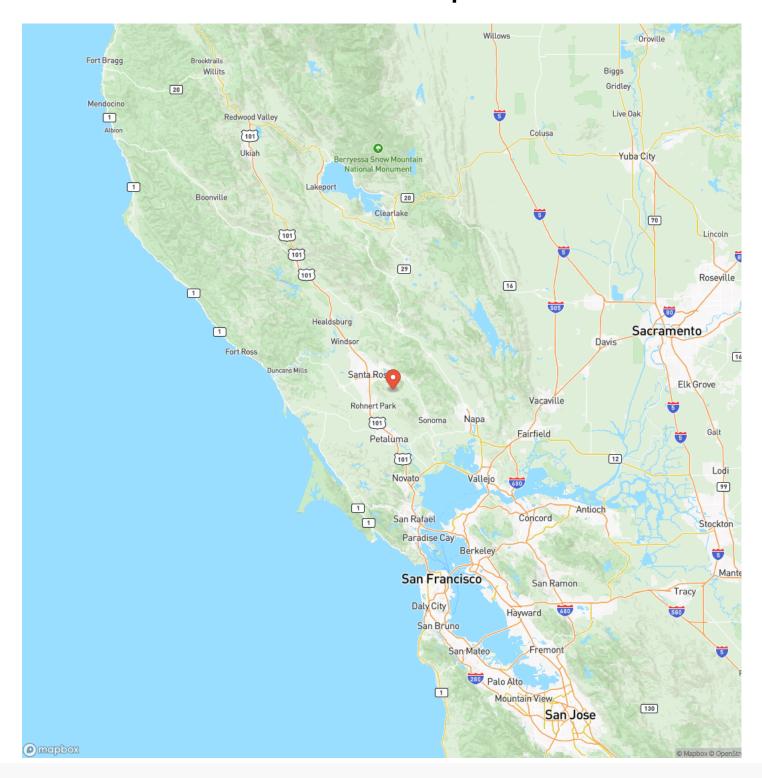
Locator Map





MORE INFO ONLINE:


Locator Map





MORE INFO ONLINE:

Satellite Map





LISTING REPRESENTATIVE For more information contact:



NOTEC

Representative

Andrew Ryan

Mobile

(707) 799-1289

Email

andrewryan@ryanranches.com

Address

707 Merchant Street

City / State / Zip

Vacaville, CA 95688

NOTES		



<u>NOTES</u>	



DISCLAIMERS

Information in this brochure is provided solely for information purposes and does not constitute an offer to sell or advertise real estate outside the states in which broker or agent licensed. The information presented has been obtained from sources deemed to be reliable, is not guaranteed or warranted by the agent, broker, or the sellers of these properties. This offering is subject to errors, omissions, prior sale, price change, correction or withdrawal from the market without notice. All references to age, square footage, income, expenses, acreage, carrying capacity, and land classification, etc. are approximate. Prospective buyers are chargeable with and expected to conduct their own independent investigation of the information and the property and to rely only on those results. Sellers reserve the right to acc or reject any and all offers without liability to any buyer or cooperating broker.

Maps are provided for illustration purposes only, the accuracy is not warranted. Parcels on interactive maps are not adjusted to match at backgrounds. This information is for reference purposes only and is not a legal document. Data maps contain errors. The seller and selle agent are making known to all potential buyers that there may be variations between the location of the existing fence lines and the lega description of the deeded property. Seller and seller's agent make no warranties with regard to the location of the fence lines in relations to the deeded property lines, nor does the Seller make any warranties or representations with regard to the specific acreage contained within the fenced property lines. Seller is selling the property in an "as is" condition, which includes the location of the fences as they exis Boundaries shown on the accompanying maps are approximate, based on county parcel data. The maps are not to scale. The accuracy o the maps is not guaranteed. Prospective buyers are encouraged to verify fence lines, deeded property lines and acreages using a license surveyor at their own expense.



California Outdoor Properties, Inc Serving California Vacaville, CA 95688 (707) 455-4444 californiaoutdoorproperties.com

