Bidwell Alturas Ranch 0000 County Road 75 Alturas, CA 96101

\$1,950,000 1,400± Acres Modoc County









### **SUMMARY**

**Address** 

0000 County Road 75

City, State Zip

Alturas, CA 96101

County

**Modoc County** 

Type

Ranches

Latitude / Longitude

41.485652 / -120.641082

Acreage

1,400

Price

\$1,950,000

## **Property Website**

https://www.landleader.com/property/bidwell-alturas-ranch-modoc-california/40561









### **PROPERTY DESCRIPTION**

Located just a few miles just southwest of Alturas, lays the Bidwell cattle grazing ranch, with some dry land farming, BLM leased ground, along with a much sought after Forest Service Grazing Permit in Devils Garden! The ranch is listed at \$1,950,000 The ranch consists of 1,400 contiguous acres, fully fenced and cross fenced. With an additional 320 acres of BLM leased ground, also contiguous and fenced. Seasonal stock ponds and about 200 acres in dry land farm ground. Set of corrals on the south end of the ranch. Topography is level to rolling, mixture of meadows and hillsides with juniper and sage brush. The USFS Timber Mt. grazing permit in the Devils Garden is a huge plus. With a 475 cow/calf allotment from May 1st to October 1st. The permitted area is 90 thousand fenced acres, shared with one other brand. Good set of corrals for gathering on a 100-year lease, with 13 years into the lease as of 2023. The permit is valued at \$1,200,000. Ranch and Permit can be sold together for \$3,150,000. Permit can be sold separately.

- Great location and county road frontage.
- 200 acres in dry land farming.
- · Numerous home sites.
- Deeded 1400 acres with additional 320 BLM lease is valued at \$1,950,000
- USFS permit in Devils Garden valued at \$1,200,000
- · Just minutes to Alturas.











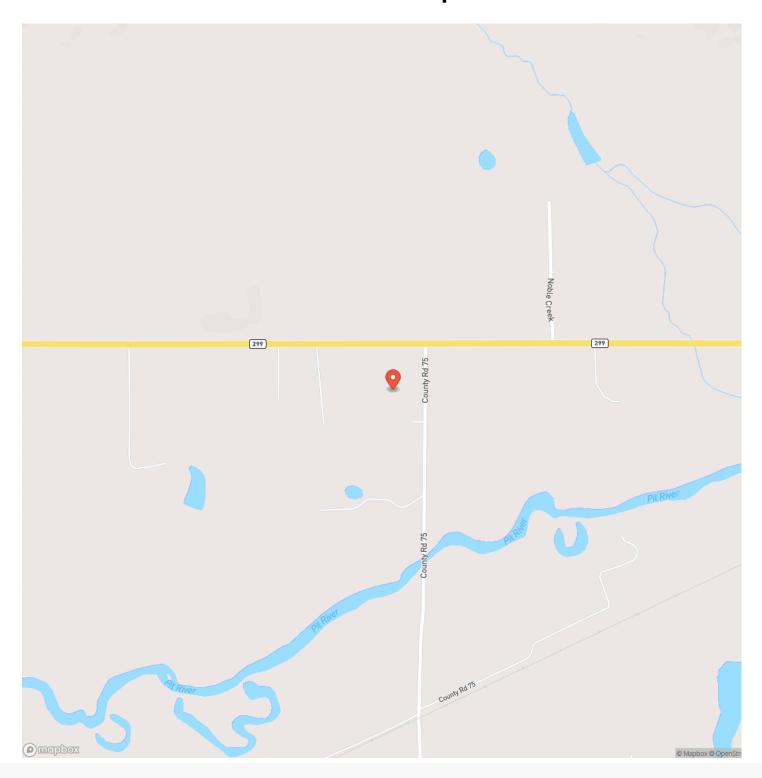






# **MORE INFO ONLINE:**

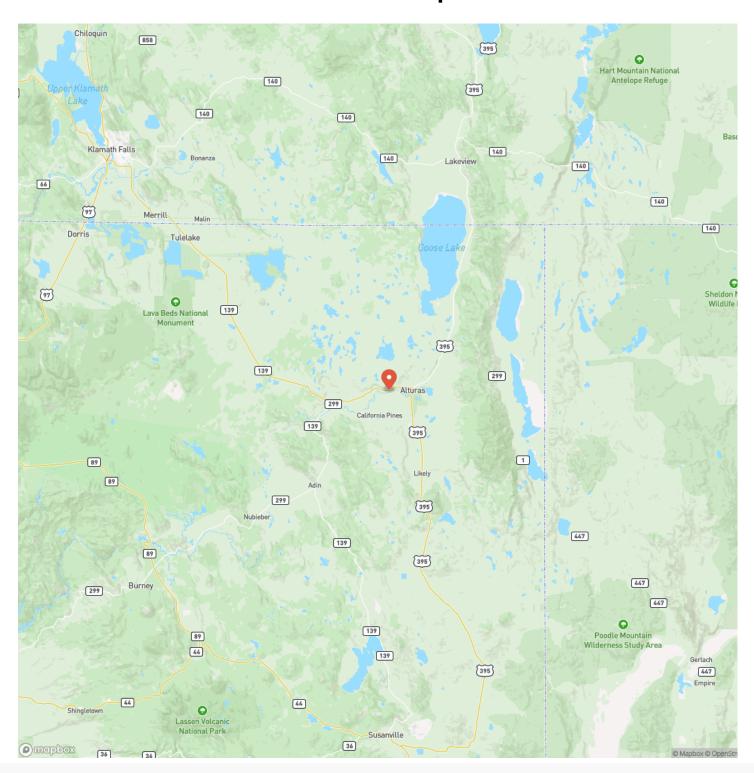
# **Locator Map**





# **MORE INFO ONLINE:**


# **Locator Map**





## **MORE INFO ONLINE:**

# **Satellite Map**





# LISTING REPRESENTATIVE For more information contact:



## Representative

Donna Utterback

#### Mobile

(530) 336-6869

### **Email**

fallriverproperties@frontiernet.net

#### **Address**

43603 HWY 299

### City / State / Zip

Fall River Mills, CA 96028

<u>NOTES</u>			



<u>NOTES</u>	



#### **DISCLAIMERS**

Information in this brochure is provided solely for information purposes and does not constitute an offer to sell or advertise real estate outside the states in which broker or agent licensed. The information presented has been obtained from sources deemed to be reliable, but is not guaranteed or warranted by the agent, broker, or the sellers of these properties. This offering is subject to errors, omissions, prior sale, price change, correction or withdrawal from the market without notice. All references to age, square footage, income, expenses, acreage, carrying capacity, and land classification, etc. are approximate. Prospective buyers are chargeable with and expected to conduct their own independent investigation of the information and the property and to rely only on those results. Sellers reserve the right to accept or reject any and all offers without liability to any buyer or cooperating broker.

Maps are provided for illustration purposes only, the accuracy is not warranted. Parcels on interactive maps are not adjusted to match aerial backgrounds. This information is for reference purposes only and is not a legal document. Data maps contain errors. The seller and seller's agent are making known to all potential buyers that there may be variations between the location of the existing fence lines and the legal description of the deeded property. Seller and seller's agent make no warranties with regard to the location of the fence lines in relationship to the deeded property lines, nor does the Seller make any warranties or representations with regard to the specific acreage contained within the fenced property lines. Seller is selling the property in an "as is" condition, which includes the location of the fences as they exist. Boundaries shown on the accompanying maps are approximate, based on county parcel data. The maps are not to scale. The accuracy of the maps is not guaranteed. Prospective buyers are encouraged to verify fence lines, deeded property lines and acreages using a licensed surveyor at their own expense.



California Outdoor Properties, Inc Serving California Vacaville, CA 95688 (707) 455-4444 californiaoutdoorproperties.com

