0 E Antelope Rd 0 E Antelope Rd Eagle Point, OR 97524

\$390,000 160.140± Acres Jackson County









SUMMARY

Address

0 E Antelope Rd

City, State Zip

Eagle Point, OR 97524

County

Jackson County

Type

Undeveloped Land

Latitude / Longitude

42.3603 / -122.7011

Taxes (Annually)

1705

Acreage

160.140

Price


\$390,000

Property Website

https://www.landleader.com/property/0-e-antelope-rd-jackson-oregon/40005









PROPERTY DESCRIPTION

160 Acres of prime hunting / recreational property located in Southern Oregon with homesite approval. Hunting opportunities include Roosevelt Elk, Black Tail Deer, Wild Turkey, and Black Bear. Over 4500 acres of BLM are adjacent to the property on two sides. Elevation ranges from 2000 - 2680 ft. Property has multiple skid roads and trails to enjoy horseback riding, hiking and ATV riding. Owner financing available to qualified buyers.









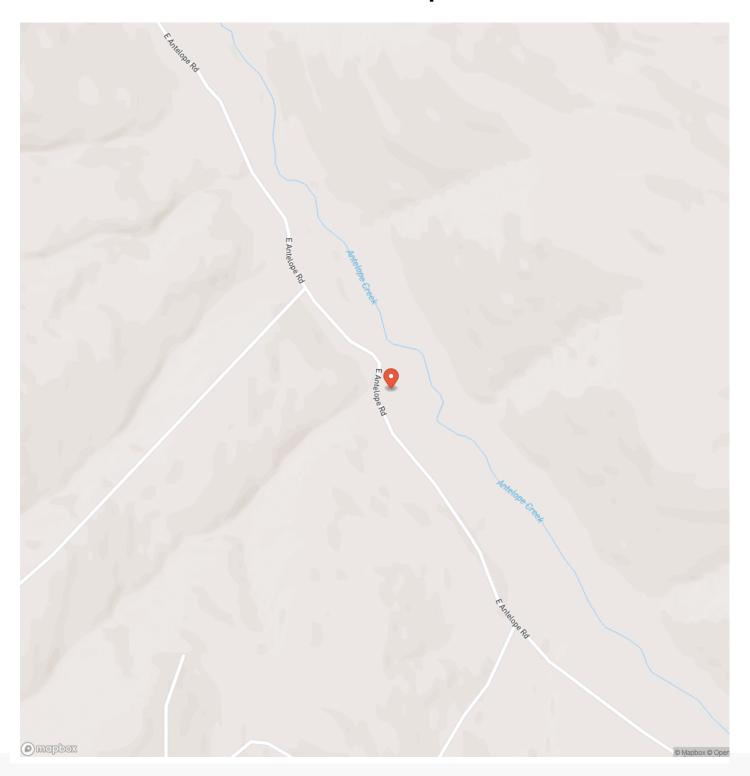






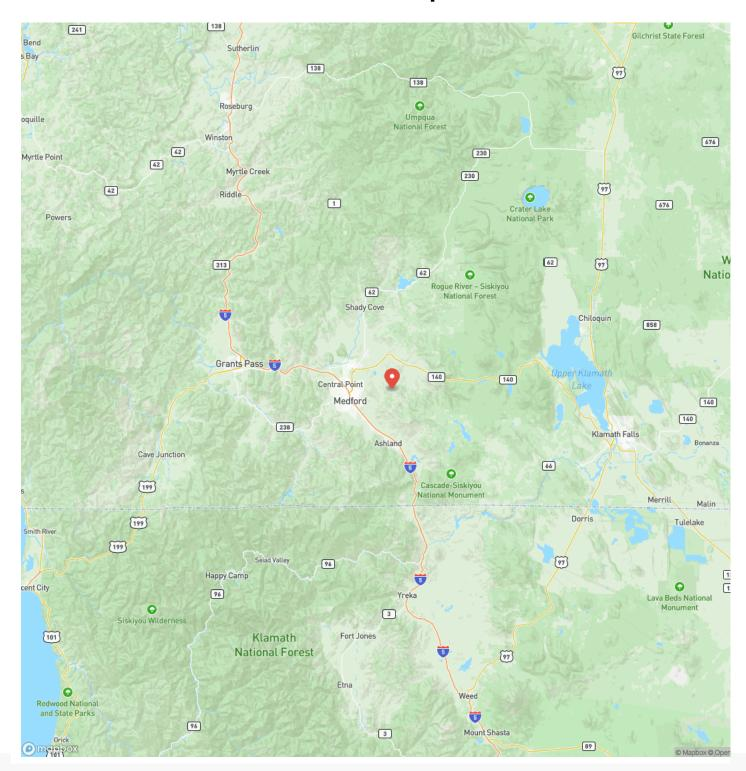


Locator Map






Locator Map





Satellite Map





LISTING REPRESENTATIVE

For more information contact:



Representative

Tom Damon

Mobile

(541) 944-2344

Email

Tom@landandwildlife.com

Address

2389 Terri Drive

City / State / Zip

Medford, OR 97504

<u>NOTES</u>			



<u>NOTES</u>			
_			



DISCLAIMERS

Information in this brochure is provided solely for information purposes and does not constitute an offer to sell or advertise real estate outside the states in which broker or agent licensed. The information presented has been obtained from sources deemed to be reliable, but is not guaranteed or warranted by the agent, broker, or the sellers of these properties. This offering is subject to errors, omissions, prior sale, price change, correction or withdrawal from the market without notice. All references to age, square footage, income, expenses, acreage, carrying capacity, and land classification, etc. are approximate. Prospective buyers are chargeable with and expected to conduct their own independent investigation of the information and the property and to rely only on those results. Sellers reserve the right to accept or reject any and all offers without liability to any buyer or cooperating broker.

Maps are provided for illustration purposes only, the accuracy is not warranted. Parcels on interactive maps are not adjusted to match aerial backgrounds. This information is for reference purposes only and is not a legal document. Data maps contain errors. The seller and seller's agent are making known to all potential buyers that there may be variations between the location of the existing fence lines and the legal description of the deeded property. Seller and seller's agent make no warranties with regard to the location of the fence lines in relationship to the deeded property lines, nor does the Seller make any warranties or representations with regard to the specific acreage contained within the fenced property lines. Seller is selling the property in an "as is" condition, which includes the location of the fences as they exist. Boundaries shown on the accompanying maps are approximate, based on county parcel data. The maps are not to scale. The accuracy of the maps is not guaranteed. Prospective buyers are encouraged to verify fence lines, deeded property lines and acreages using a licensed surveyor at their own expense.



Land and Wildlife LLC Serving Oregon, Washington, and Idaho Medford, OR 97504 (866) 559-3478

https://www.landleader.com/brokerage/land-and-wildlife-llc

LAND AND WILDLIFE COM-