Osawatomie Hunt Tract 2 Bethel Church Road Osawatomie, KS 66064 **\$268,299** 53.650± Acres Miami County









SUMMARY

Address

Bethel Church Road

City, State Zip

Osawatomie, KS 66064

County

Miami County

Турє

Farms, Recreational Land, Riverfront

Latitude / Longitude

38.5162 / -94.9938

Acreage

53.650

Price

\$268,299

Property Website

https://livingthedreamland.com/property/osawatomie-hunt-tract-2-miami-kansas/39665/










PROPERTY DESCRIPTION

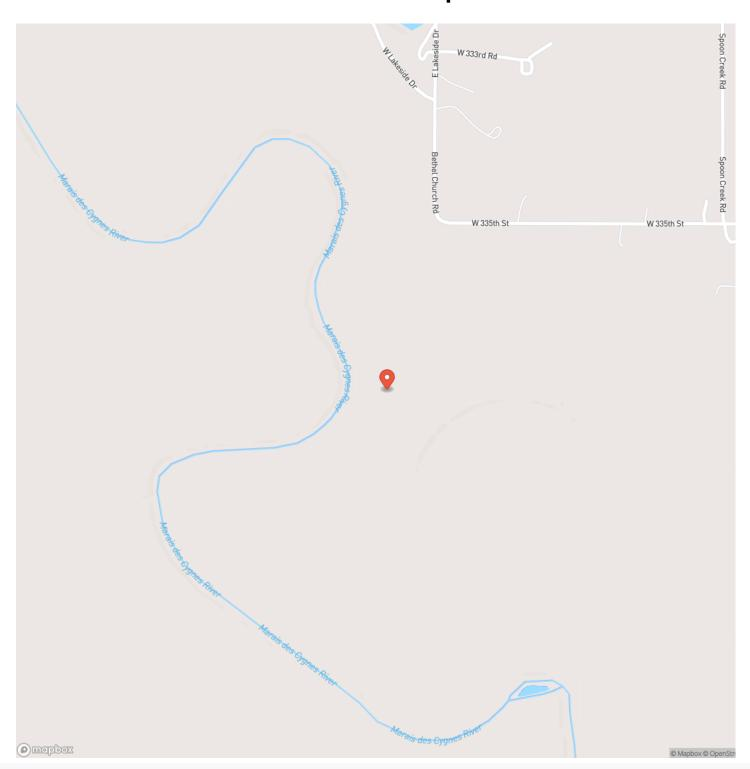
Here is a hard to find Miami County property just right outside of Osawatomie city limits. Although close to town, this property makes yo feel like you are in the middle of God's country! Consisting of 53.65+/- acres of Marais Des Cynges River bottom this tract has some high yielding tillable ground while being a small acreage killer hunting property as well. There is currently 36 acres being cropped on a 1/3 sha to owner. The river bottom has constant deer movement being a natural funnel for them moving up and down the river. This property has 3/4 mile river frontage giving great opportunity for some kayaking and fishing. Call today so you can come see this one for yourself!





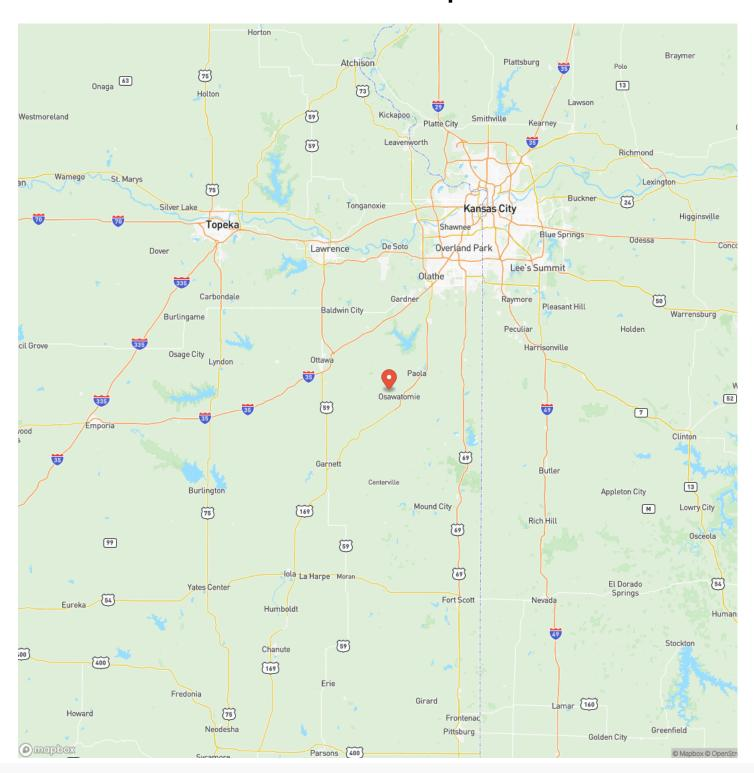


Locator Map






Locator Map





Satellite Map





LISTING REPRESENTATIVE For more information contact:



Representative

Katie Cottrell

Mobile

(573) 201-8888

Office

(855) 289-3478

Email

kkathleen.hoefer@gmail.com

Address

515 S FRANKLIN ST

City / State / Zip CUBA, MO 65453

NOTES		
-		



<u>NOTES</u>	



DISCLAIMERS

Information in this brochure is provided solely for information purposes and does not constitute an offer to sell or advertise real estate outside the states in which broker or agent licensed. The information presented has been obtained from sources deemed to be reliable, is not guaranteed or warranted by the agent, broker, or the sellers of these properties. This offering is subject to errors, omissions, prior sale, price change, correction or withdrawal from the market without notice. All references to age, square footage, income, expenses, acreage, carrying capacity, and land classification, etc. are approximate. Prospective buyers are chargeable with and expected to conduct their own independent investigation of the information and the property and to rely only on those results. Sellers reserve the right to acc or reject any and all offers without liability to any buyer or cooperating broker.

Maps are provided for illustration purposes only, the accuracy is not warranted. Parcels on interactive maps are not adjusted to match as backgrounds. This information is for reference purposes only and is not a legal document. Data maps contain errors. The seller and selle agent are making known to all potential buyers that there may be variations between the location of the existing fence lines and the lega description of the deeded property. Seller and seller's agent make no warranties with regard to the location of the fence lines in relations to the deeded property lines, nor does the Seller make any warranties or representations with regard to the specific acreage contained within the fenced property lines. Seller is selling the property in an "as is" condition, which includes the location of the fences as they exis Boundaries shown on the accompanying maps are approximate, based on county parcel data. The maps are not to scale. The accuracy o the maps is not guaranteed. Prospective buyers are encouraged to verify fence lines, deeded property lines and acreages using a license surveyor at their own expense.



Living The Dream Outdoor Properties 515 S. Franklin St Cuba, MO 65453 (855) 289-3478 https://livingthedreamland.com/

