Chariton County Bucks & Ducks Highway 24 Keytesville, MO 65261

\$798,000 220± Acres Chariton County









#### **SUMMARY**

**Address** 

Highway 24

City, State Zip

Keytesville, MO 65261

County

**Chariton County** 

Type

Hunting Land, Recreational Land

Latitude / Longitude

39.4344 / -92.954

Taxes (Annually)

227

**Acreage** 

220

Price

\$798,000

### **Property Website**

https://livingthedreamland.com/property/chariton-county-bucks-ducks-chariton-missouri/39304/









### **PROPERTY DESCRIPTION**

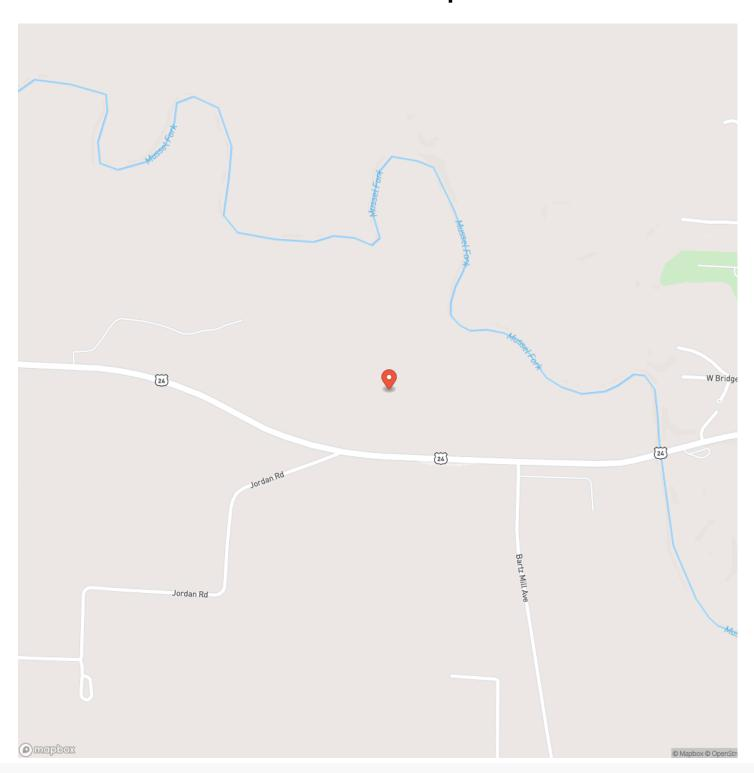
Check out this action packed 220 acres located right outside Keytesville, MO! Not many properties offer a combination of waterfowl hunting along with deer hunting at the le this property does. Approx 9ac of flooded duck ponds offer some of the best duck hunting around. This property is also a stellar hunting tract as I jumped many deer & turkey while walking it. The entire north line borders the Mussell Fork River and has tons of deer trails coming into the property. There is food to the north and food to the south with 220ac being the largest wooded tract around offering great bedding for the deer. This property is enrolled in a WRP program through conservation. There is approx \$160,000 gross timber on the property that can be timbered with verification from forester on which trees can be harvested. You have to come check this one out to see how diverse it really is, as it offers a little bit of everything. Not to mention the mushroom hunting!





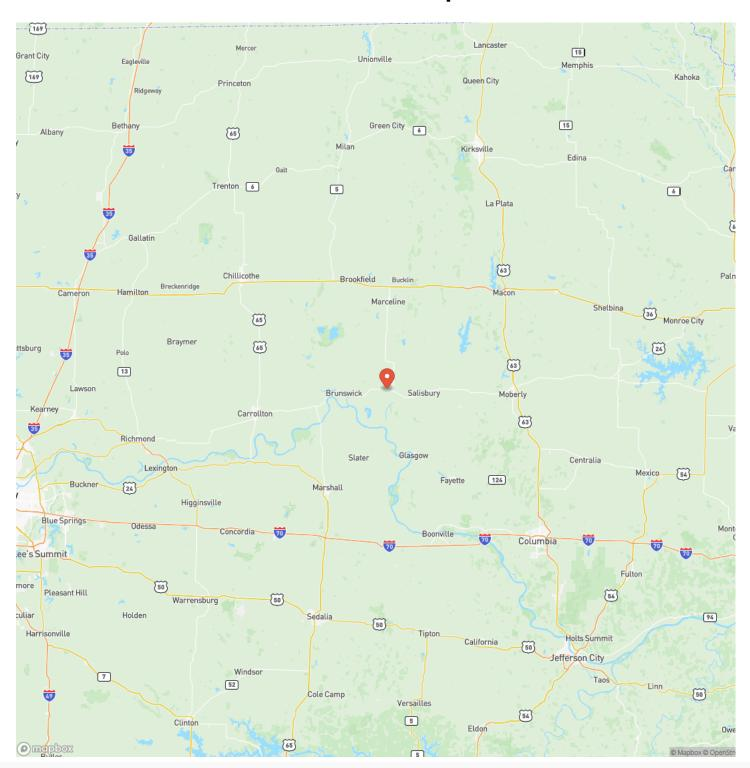


# **Locator Map**



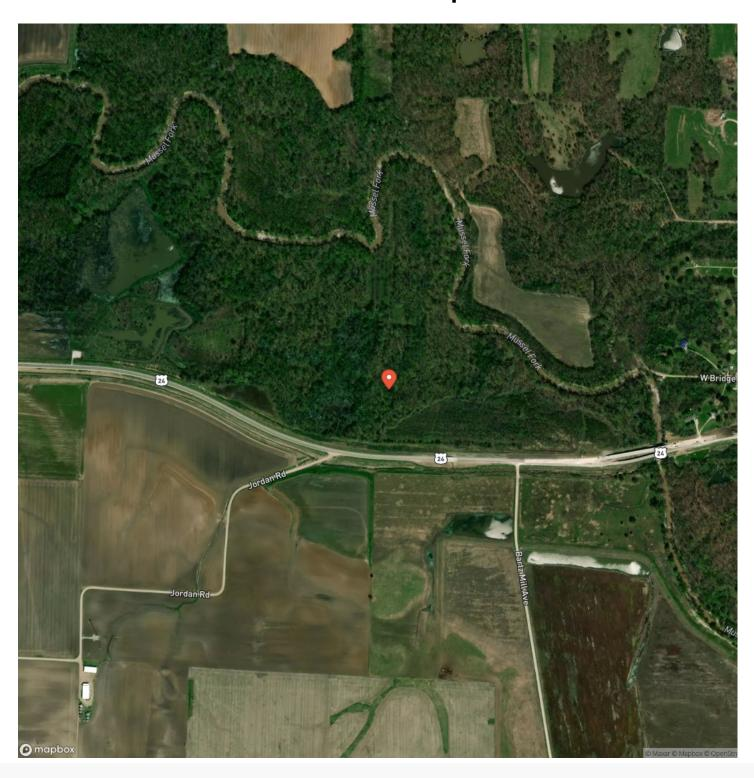


## **Locator Map**





# **Satellite Map**





# LISTING REPRESENTATIVE For more information contact:



NIOTEC

Representative

Hunter Hindman

Mobile

(636) 373-1509

Email

hunterh09@yahoo.com

**Address** 

100 Chesterfield Parkway

City / State / Zip

Chesterfield, MO 63005

NOTES		



<u>NOTES</u>	



#### **DISCLAIMERS**

Information in this brochure is provided solely for information purposes and does not constitute an offer to sell or advertise real estate outside the states in which broker or agent licensed. The information presented has been obtained from sources deemed to be reliable, is not guaranteed or warranted by the agent, broker, or the sellers of these properties. This offering is subject to errors, omissions, prior sale, price change, correction or withdrawal from the market without notice. All references to age, square footage, income, expenses, acreage, carrying capacity, and land classification, etc. are approximate. Prospective buyers are chargeable with and expected to conduct their own independent investigation of the information and the property and to rely only on those results. Sellers reserve the right to acc or reject any and all offers without liability to any buyer or cooperating broker.

Maps are provided for illustration purposes only, the accuracy is not warranted. Parcels on interactive maps are not adjusted to match as backgrounds. This information is for reference purposes only and is not a legal document. Data maps contain errors. The seller and selle agent are making known to all potential buyers that there may be variations between the location of the existing fence lines and the lega description of the deeded property. Seller and seller's agent make no warranties with regard to the location of the fence lines in relations to the deeded property lines, nor does the Seller make any warranties or representations with regard to the specific acreage contained within the fenced property lines. Seller is selling the property in an "as is" condition, which includes the location of the fences as they exis Boundaries shown on the accompanying maps are approximate, based on county parcel data. The maps are not to scale. The accuracy o the maps is not guaranteed. Prospective buyers are encouraged to verify fence lines, deeded property lines and acreages using a license surveyor at their own expense.



Living The Dream Outdoor Properties 515 S. Franklin St Cuba, MO 65453 (855) 289-3478 https://livingthedreamland.com/

