Rockin Sunrise Ranch 661-720 Susanville Road Bieber, CA 96009 \$335,000 70± Acres Lassen County









### **SUMMARY**

**Address** 

661-720 Susanville Road

City, State Zip

Bieber, CA 96009

County

Lassen County

Type

Farms, Recreational Land, Single Family

Latitude / Longitude

41.13 / -121.081

**Dwelling Square Feet** 

1368

**Bedrooms / Bathrooms** 

3/2

Acreage

70

**Price** 

\$335,000

**Property Website** 

https://www.landleader.com/property/rockin-sunrise-ranch-lassen-california/38251









### **PROPERTY DESCRIPTION**

The Rockin Sunrise Ranch offers 70 acres, with 50 acres of farm ground. This is a neat little ranch with a 1750 sf hay and equipment barn and two story farmhouse.

#### Property Highlights:

- The 2-storyfarmhouse has 3 bedrooms and 2 baths with front and side covered porches, perfect spot to sit with your morning coffee.
- All fenced and cross fenced with corrals around barn.
- The ranch is level and could be used for grazing.
- The ranch has been irrigated by wheel line. The ag well and wheel lines have not been used for several years.
- There is a woodshed and storage shed.
- Located just 2 miles from town.
- Great views of the valley, plus Mt. Shasta and Mt. Lassen.
- This is a perfect ranch for the "Gentleman Farmer". Big enough to raise a crop and a few cows, and still have time to enjoy the great outdoo











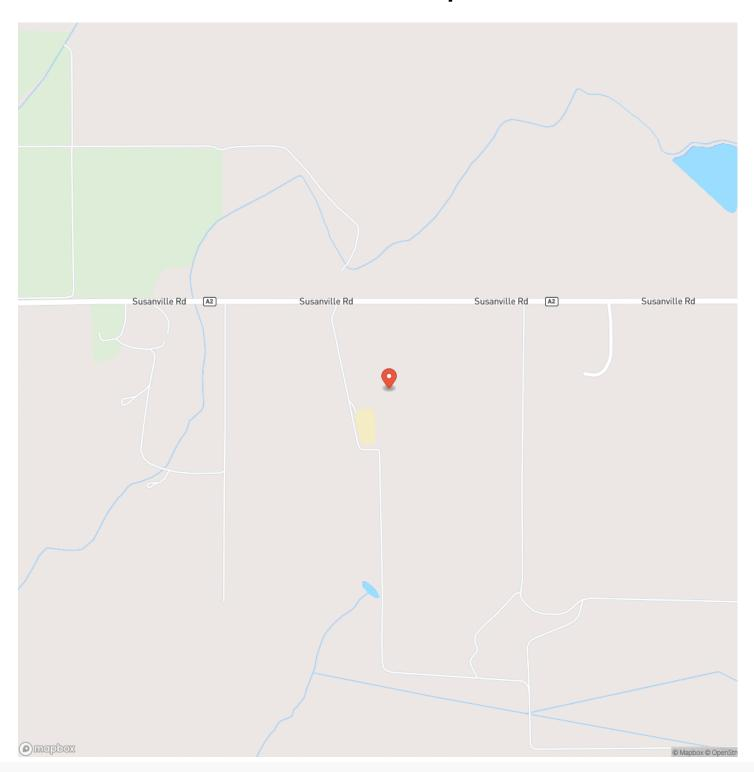






## **MORE INFO ONLINE:**

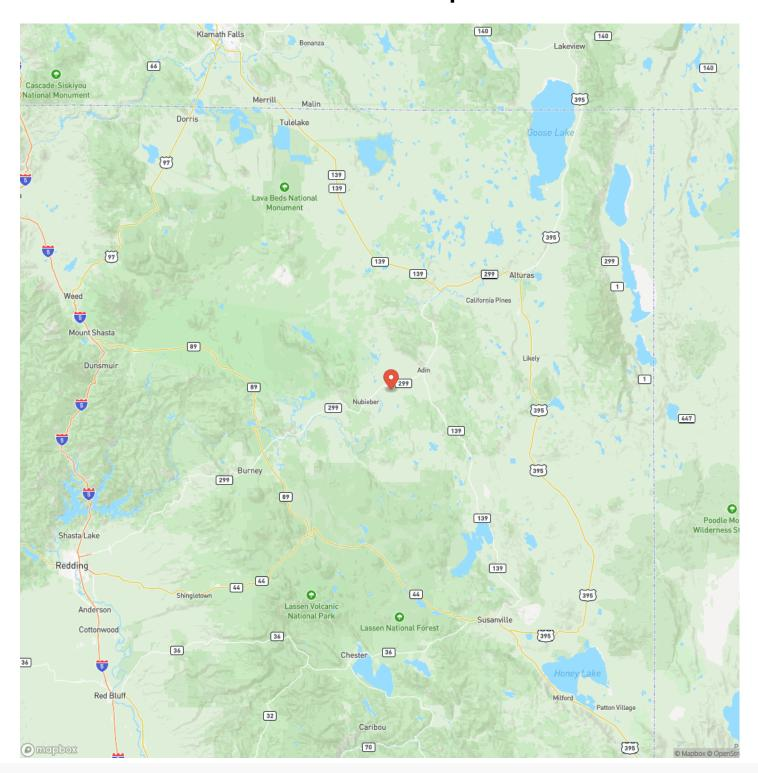
# **Locator Map**





# MORE INFO ONLINE:

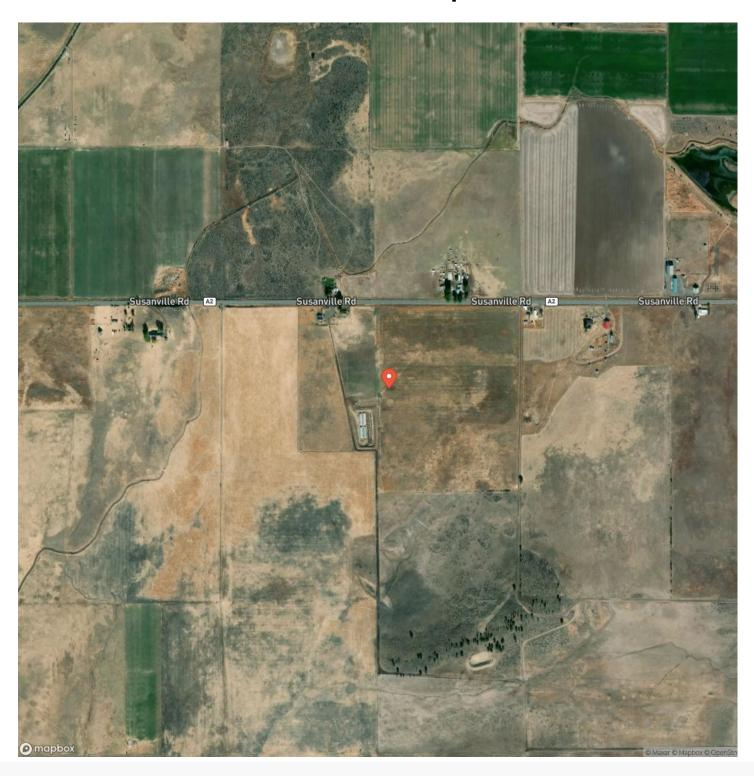
# **Locator Map**





# **MORE INFO ONLINE:**

# **Satellite Map**





# LISTING REPRESENTATIVE For more information contact:



NOTEC

### Representative

Donna Utterback

### Mobile

(530) 336-6869

### Email

fallriverproperties@frontiernet.net

#### **Address**

43603 HWY 299

### City / State / Zip

Fall River Mills, CA 96028

NOTES		



<u>NOTES</u>	



#### **DISCLAIMERS**

Information in this brochure is provided solely for information purposes and does not constitute an offer to sell or advertise real estate outside the states in which broker or agent licensed. The information presented has been obtained from sources deemed to be reliable, is not guaranteed or warranted by the agent, broker, or the sellers of these properties. This offering is subject to errors, omissions, prior sale, price change, correction or withdrawal from the market without notice. All references to age, square footage, income, expenses, acreage, carrying capacity, and land classification, etc. are approximate. Prospective buyers are chargeable with and expected to conduct their own independent investigation of the information and the property and to rely only on those results. Sellers reserve the right to acc or reject any and all offers without liability to any buyer or cooperating broker.

Maps are provided for illustration purposes only, the accuracy is not warranted. Parcels on interactive maps are not adjusted to match at backgrounds. This information is for reference purposes only and is not a legal document. Data maps contain errors. The seller and selle agent are making known to all potential buyers that there may be variations between the location of the existing fence lines and the lega description of the deeded property. Seller and seller's agent make no warranties with regard to the location of the fence lines in relations to the deeded property lines, nor does the Seller make any warranties or representations with regard to the specific acreage contained within the fenced property lines. Seller is selling the property in an "as is" condition, which includes the location of the fences as they exis Boundaries shown on the accompanying maps are approximate, based on county parcel data. The maps are not to scale. The accuracy o the maps is not guaranteed. Prospective buyers are encouraged to verify fence lines, deeded property lines and acreages using a license surveyor at their own expense.



California Outdoor Properties, Inc Serving California Vacaville, CA 95688 (707) 455-4444 californiaoutdoorproperties.com

