Paddlewheel Springs-Tract 16 TBD Paddy Chapel Road-Tract 16 Roby, MO 65557

\$79,248 20.320± Acres Texas County









# Paddlewheel Springs-Tract 16 Roby, MO / Texas County

### **SUMMARY**

Address

TBD Paddy Chapel Road-Tract 16

City, State Zip

Roby, MO 65557

County

**Texas County** 

Type

Farms, Hunting Land, Recreational Land

Latitude / Longitude

37.501039 / -92.074596

Acreage

20.320

Price

\$79,248

**Property Website** 

https://livingthedreamland.com/property/paddlewheel-springs-tract-16-texas-missouri/37679/









#### **PROPERTY DESCRIPTION**


20.32 m/l acres located in Texas County. This tract joins over 7,000 acres of fantastic hunting in the Paddy Creek National Forest Area and close to the Piney River for great fishing. This parcel hsd creek frontage in the North West corner. Mature timber is on the property as well. Other tracts available. Show at will. Owner is a licensed agent. Acreage is approximate and will be surveyed before closing. Acreage and pricing subject to change based on completed survey.








## **Locator Map**






## **Locator Map**





# **Satellite Map**





### LISTING REPRESENTATIVE

For more information contact:



Representative

Jeff Browning

Mobile

(417) 260-5176

Office

(855) 289-3478

Email

jwbrowning92@gmail.com

Address

26435 Sandbar Lane

City / State / Zip

Laquey, MO 65534

<u>NOTES</u>			



**MORE INFO ONLINE:** 

<u>NOTES</u>		



#### **DISCLAIMERS**

Information in this brochure is provided solely for information purposes and does not constitute an offer to sell or advertise real estate outside the states in which broker or agent licensed. The information presented has been obtained from sources deemed to be reliable, but is not guaranteed or warranted by the agent, broker, or the sellers of these properties. This offering is subject to errors, omissions, prior sale, price change, correction or withdrawal from the market without notice. All references to age, square footage, income, expenses, acreage, carrying capacity, and land classification, etc. are approximate. Prospective buyers are chargeable with and expected to conduct their own independent investigation of the information and the property and to rely only on those results. Sellers reserve the right to accept or reject any and all offers without liability to any buyer or cooperating broker.

Maps are provided for illustration purposes only, the accuracy is not warranted. Parcels on interactive maps are not adjusted to match aerial backgrounds. This information is for reference purposes only and is not a legal document. Data maps contain errors. The seller and seller's agent are making known to all potential buyers that there may be variations between the location of the existing fence lines and the legal description of the deeded property. Seller and seller's agent make no warranties with regard to the location of the fence lines in relationship to the deeded property lines, nor does the Seller make any warranties or representations with regard to the specific acreage contained within the fenced property lines. Seller is selling the property in an "as is" condition, which includes the location of the fences as they exist. Boundaries shown on the accompanying maps are approximate, based on county parcel data. The maps are not to scale. The accuracy of the maps is not guaranteed. Prospective buyers are encouraged to verify fence lines, deeded property lines and acreages using a licensed surveyor at their own expense.



**MORE INFO ONLINE:** 

Living The Dream Outdoor Properties 515 S. Franklin St Cuba, MO 65453 (855) 289-3478 https://livingthedreamland.com/

