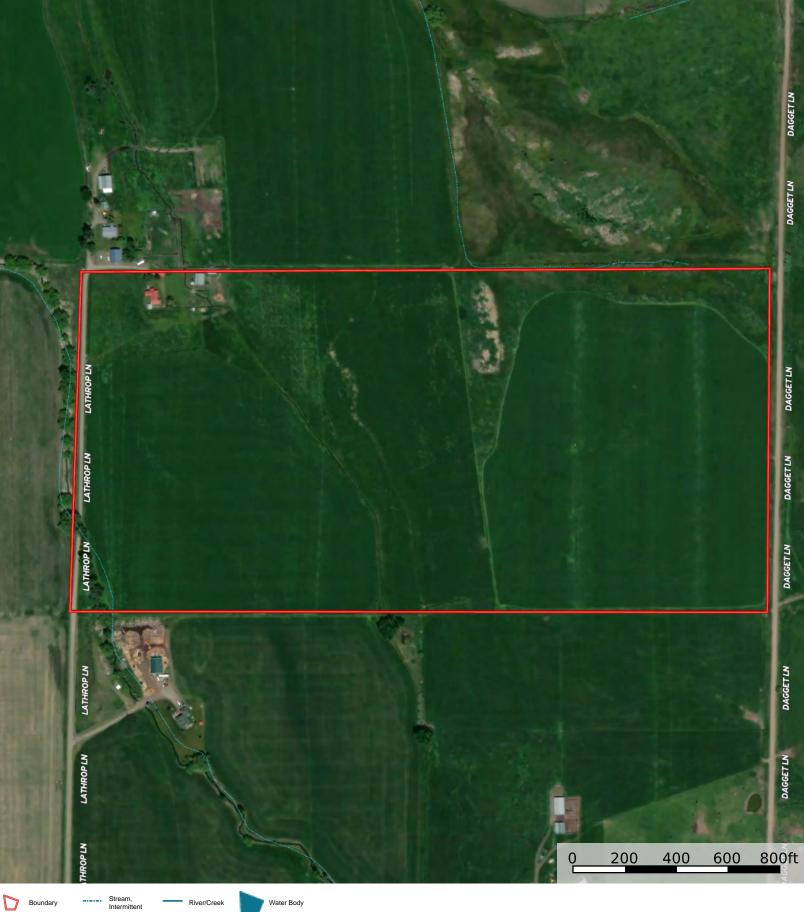
Joseph, OR 78.8 Acres Oregon, 78.8 AC +/-

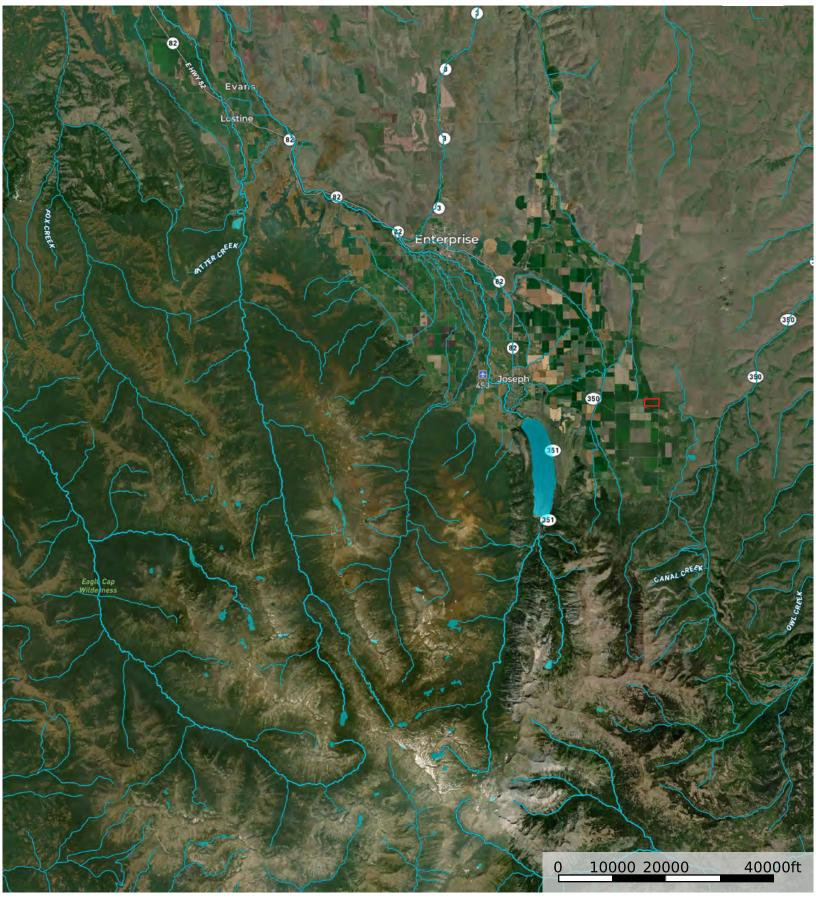




Joseph, OR 78.8 Acres Oregon, 78.8 AC +/-



Joseph, OR 78.8 Acres Oregon, 78.8 AC +/-



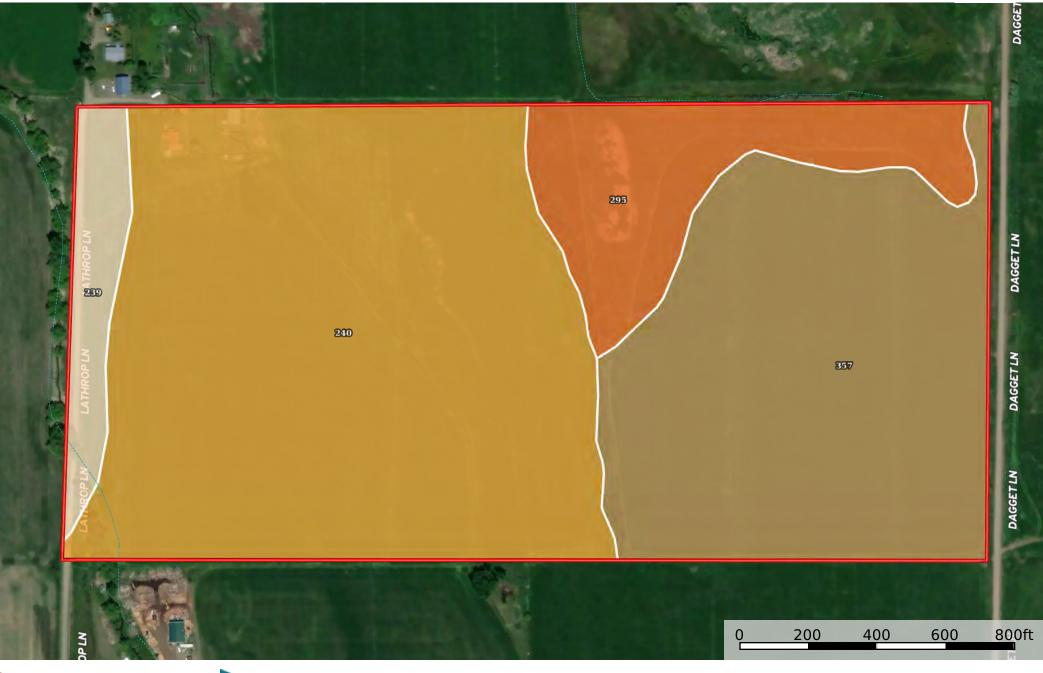
Boundary Stream, River/Creek

Water Body



The information contained herein was obtained from sources deemed to be reliable. Land idTM Services makes no warranties or guarantees as to the completeness or accuracy thereof.

Joseph, OR 78.8 Acres Oregon, 78.8 AC +/-



Boundary ----- Stream, Intermittent River/Creek

Water Body



| Boundary 81.09 ac

SOIL CODE	SOIL DESCRIPTION	ACRES	%	CPI	NCCPI	CAP
240	Redmount silt loam, 0 to 3 percent slopes	40.97	50.52	0	26	3c
357	Zumwalt-Harlow complex, 2 to 8 percent slopes	26.87	33.14	0	19	4e
295	Sturgill silt loam, 0 to 2 percent slopes	9.69	11.95	0	18	4w
239	Reavis silt loam, 0 to 3 percent slopes	3.56	4.39	0	30	3c
TOTALS		81.09(*)	100%	-	22.9	3.45

(*) Total acres may differ in the second decimal compared to the sum of each acreage soil. This is due to a round error because we only show the acres of each soil with two decimal.

Capability Legend

Increased Limitations and Hazards

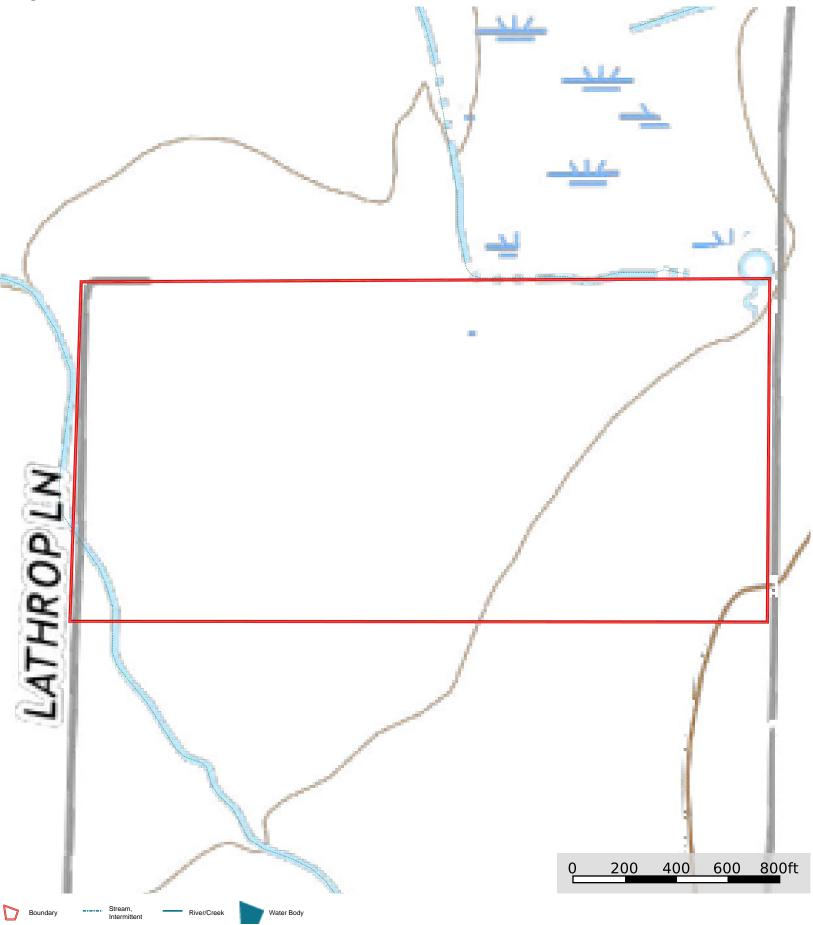
Decreased Adaptability and Freedom of Choice Users

Land, Capability								
	1	2	3	4	5	6	7	8
'Wild Life'								
Forestry					•			
Limited					+	+		
Moderate								
Intense			+					
Limited								
Moderate								
Intense								
Very Intense								

Grazing Cultivation

- (c) climatic limitations (e) susceptibility to erosion
- (s) soil limitations within the rooting zone (w) excess of water







The information contained herein was obtained from sources deemed to be reliable. Land idTM Services makes no warranties or guarantees as to the completeness or accuracy thereof.