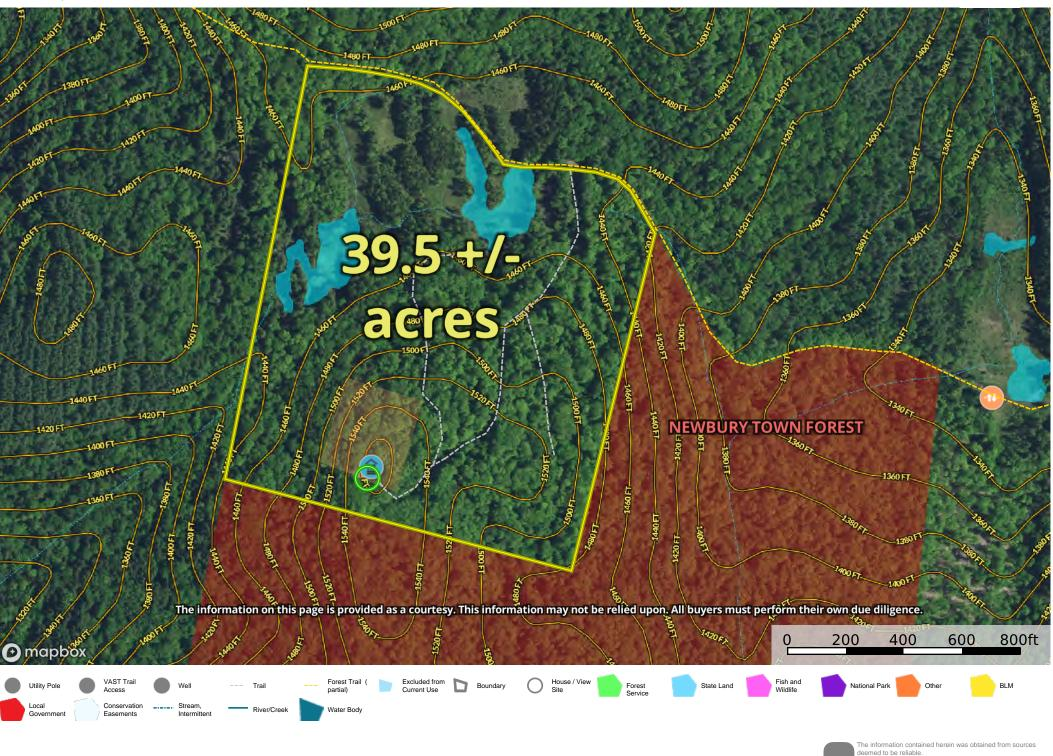
Newbury 39.5 ac - Forest Trail Vermont, 39.5 AC +/-

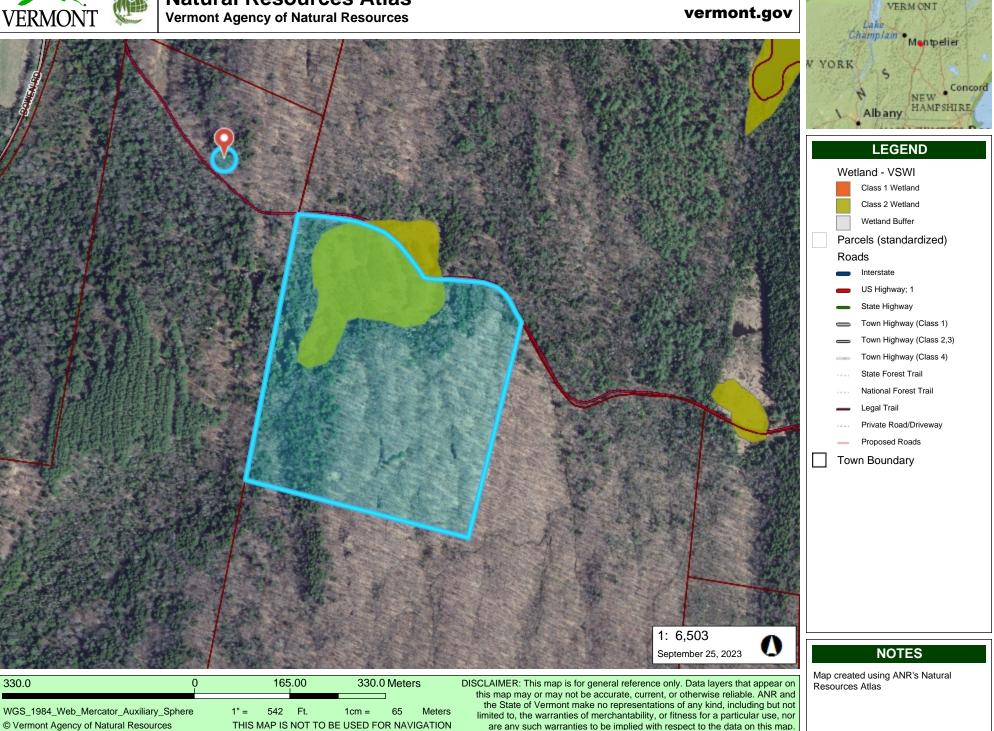


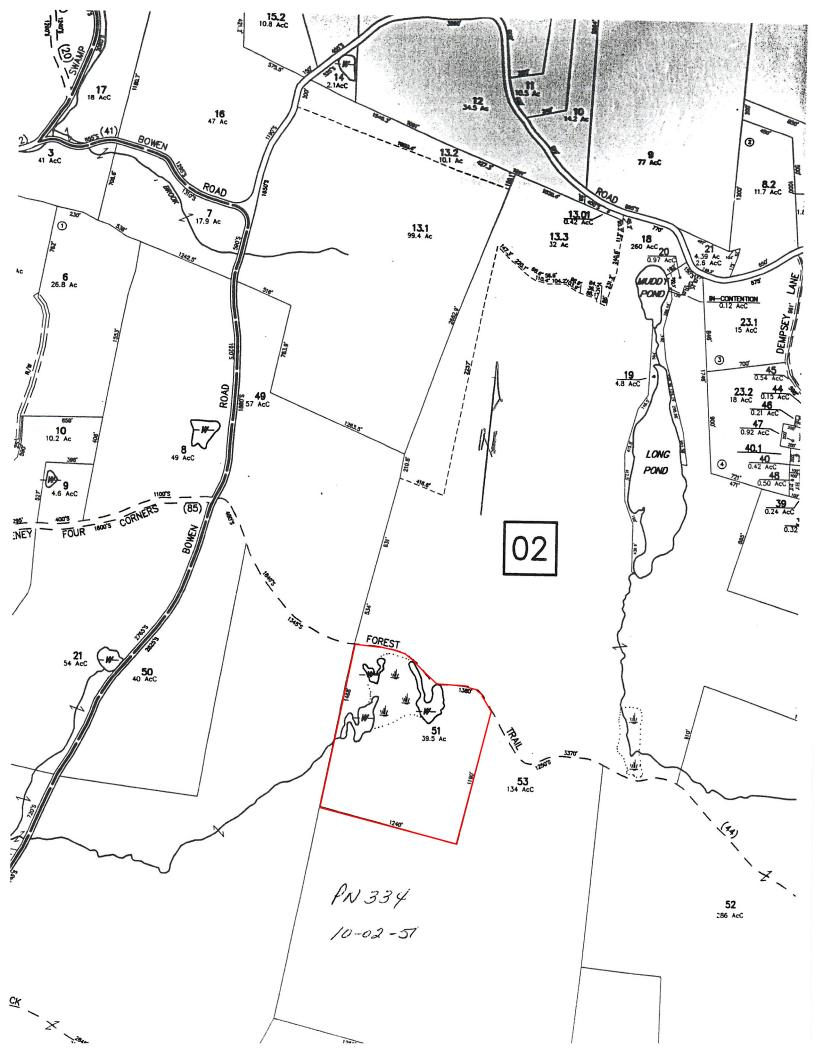
Land id<sup>™</sup> Services makes no warranties or guarantees as to the completeness or accuracy thereof.



330.0

# **Natural Resources Atlas**





# AGENCY OF NATURAL RESOURCES Department of Environmental Conservation

The Agency of Natural Resource will be performing system maintenance on October 10th from 2pm-8pm. This web site will be unavailable during that time. Well Completion Report Searchable Database Home Return If you need help, please call 802-261-5749 No Records Found Links To Any Scanned Documents: If you need help, please call 802-261-5749 Date Well Was Completed: 11-08-1999 Date Report Received: 11-24-1999 WellDrillerID: 252 Well Driller License Number: OPR License: John Gould, Gould Well Drilling Inc Drilled By: Well Report Number: 13253 Well Number/Tag Number: 13253 Comments: Town: Newbury Map Cell: 54B4 Tax Map: E-911 Address: Off Bowen Road Sub Division: Lot Number: Owner's First Name: John Owner's Last Name: Cunningham Purchaser's First Name: Purchaser's Last Name: Well Use Code: 01 = Domestic Reason for Well Code: 1 = New Supply Drilling Equipment Code: Total Depth of Well (in feet): 400.00 Yield (in GPM): 0.50 Yield Test Tested For (in hours): 0.00 Static Water Level (in feet): 40.00 Well Is Overflowing: N Date Measured: Depth To Bedrock (in feet): 6.00 Total Casing Length (in feet): 20.00 Casing Diameter (in inches): 6.00 Casing Length Below Land Surface (in feet): 18.00 Casing Length Exposed (in feet): 2.00 Casing Material: 1 = Steel Casing Weight (in lbs/foot): 19.00 Casing Finish Code: Length of Liner used (in feet): 0.00 Liner Diameter (in inches): 0.00 Liner Material: Liner Weight (in Ibs/foot): 0.00 Liner Type: Grout Type: Seal Type:

Diameter Drilled In Bedrock (in inches):	0.00
Depth Drilled In Bedrock (in feet):	0.00
Screen Make and Type:	
Screen Material:	
Screen Length (in feet):	0.00
Screen Diameter (in inches):	0.00
Screen Slot Size (in inches):	0.000
Depth to top of Screen below land surface (in feet):	0.00
Gravel Size or Type:	
Method of Sealing Casing Code:	1 = Drive shoe only
Yield Test Method Code:	
Well Development Code:	
Not Steel Casing:	Ν
Has Water Been Analyzed	Ν
Well Has Screen:	Ν
AW Partial:	Ν
Unique GIS Name:	NB13253
Latitude:	44.09277
Longitude:	-72.16928
Well Not Visible At Latitude/Longitude:	Ν
Location Determination Method:	4 = screen digitized
Well Type:	Bedrock
Depth To Liner Top (in feet):	0.00
HydroFractured:	Ν
Hydro Fractured Resulting Flow (GPM):	0.00
Well Location Submitted As A Dot On A Map:	Ν
Abandoned Per Water Supply Rule:	Ν
Date Of Abandonment:	
Reason For Abandonment:	
Well Driller Supervising Abandonment:	
Date Of Deepening or Hydrofracture:	
Well Driller Deepened/Fractured:	
Provided VDH Info To Owner:	Ν
Signed Form:	Ν
Well Status:	Available For Use
RecordStatus:	A
UOE:	
	12/21/1999 12:00:00 AM
UOC:	Tim Phillips
DOC:	8/28/2023 4:59:40 PM
WellReportID:	78060

If you need help, please call 802-261-5749

		<u>Starting</u> Depth	<u>Ending</u> Depth	<u>Water</u> Bearing	<u>Lithology</u> Code	Code Description	Lithology Description
	<u>View</u>	0.00	6.00		D	Topsoil	topsoil
	<u>View</u>	6.00	20.00		R	Rock, bedrock, ledge	soft It gray granite
Lithology	<u>View</u>	20.00	240.00		R	Rock, bedrock, ledge	hard gray granite
	<u>View</u>	240.00	320.00		R	Rock, bedrock, ledge	quartz
	<u>View</u>	320.00	400.00		R	Rock, bedrock, ledge	gray granite

If you need help, please call 802-261-5749

Deepened/HydroFractured No Records Found

If you need help, please call 802-261-5749

	Closure Log	No Records Found				
If you need help, please call 802-261-5749						
		Date Of Change	User Who Changed	Field Name	New Value	Old Value
	Change Log	8/28/2023 4:59:40 PM	Tim Phillips	SignedForm	N	NULL
		1/8/2019 9:48:07 AM	Tim Phillips	WellType	Bedrock	

If you need help, please call 802-261-5749

A Vermont Government Website Copyright © 2015 State of Vermont. All rights reserved Accessibility Policy + Privacy Policy

# 173 357

### WARRANTY DEED

KNOW ALL PERSONS BY THESE PRESENTS That We, JOHN CUNNINGHAM and SHELLEY CUNNINGHAM, husband and wife, both of Punta Gorda in the County of Charlotte and State of Florida, Grantors, in consideration of One Dollar and other valuable consideration paid to our full satisfaction by MARGOT ELENAH NEWMAN of Weare in the County of Hillsborough and State of New Hampshire, Grantee, by these presents, do freely GIVE, GRANT, SELL, CONVEY AND CONFIRM unto the said Grantee, Margot Elenah Newman, and her heirs and assigns forever, a certain piece of land in Newbury in the County of Orange and State of Vermont, described as follows, viz:

Being a parcel of land situated on Forrest Trail [f/k/a "New Road"] in the Town of Newbury, and being all and the same lands and premises conveyed to John Cunningham and Shelley Cunningham by Warranty Deed of William Parrott dated November 12, 1998 and recorded in Book 113, Page 190 of the Newbury Land Records, wherein said premises are more particularly described as follows:


"Being all the same land and premises conveyed to William Parrott by Warranty Deed of Peter C. Seddon, dated August 9, 1983 and recorded at Book 70 Page 396 of the Newbury Land Records wherein said premises are more particularly described as follows:

'Being all my right, title and interest in and to the same land and premises conveyed to Peter C. Seddon and William Parrott by Warranty Deed of Howard E. Edsall, Richard J. Fresolone, and Russell S. Cooper and Marjorie M. Cooper dated June 9, 1980 and recorded in Book 65, Pages 281-284 of the Newbury Land Records wherein said premises are more particularly described as follows:

'A certain tract or parcel of land, containing approximately 39.5 acres, more or less, situate on the southerly side of a New Road, which road leads to Town Road #41 and Town Road #44. Said premises are depicted on a certain survey plan or map entitled "Land Survey For Howard E. Edsall, Newbury, Vermont, Scale 1" = 200', March 1980, Northeast Surveys, Waterford, Vermont" and are bounded and described as follows:

'Commencing at an existing stone pile, located on the southerly side of said New Road, at the junction of these premises and land, now or formerly of one Burton; thence proceeding South 28° West along a blazed line, separating these premises and land, now or formerly of said Burton, a distance of 1,468 feet, more or less, to an iron pin which point marks the southwesterly corner of these premises; thence turning an angle to the left and proceeding South 60° East, along a blazed line, separating these premises and land of R. Carlson, a distance of 1,240 feet, more or less, to an iron pin, which point marks the southeasterly corner of these premises; thence turning an angle to the left and proceeding North 28° East, along a blazed line, separating these premises and land of R. Carlson, a distance of 1,190 feet, more or less, to an iron pin, set on the southerly side of said New Road, which point marks the northeasterly corner of these premises; thence turning an angle to the left and proceeding and running along the southerly edge of said New Road, a distance of 1,380 feet, more or less, to the point of beginning.

'Meaning and intending to convey the same land and premises as deeded to Howard E. Edsall by Warranty Deed of Earle G. Page, which deed is dated August 4, 1965, and recorded in Book 49, Page 150 of the Newbury Land Records; by Warranty Deed of Howard E. Edsall to Russell S. Cooper and Marjorie M. Cooper which deed is dated March 16, 1966 and recorded in Book 49, Page 242 and Warranty Deed of Howard E. Edsall to Richard J. Fresolone, dated March 16, 1966 and recorded in Book 49, Page 241 of the Newbury Land Records.'



Vermont Property Transfer

32 V.S.A. Cha

ACKNOWL

Signed



"Also meaning and intending to convey to the Grantees herein and their heirs and assigns, all right, title and interest of the Grantor herein, William Parrott, as acquired by virtue of the above mentioned deed from Howard E. Edsall, et al. to Peter C. Seddon and William Parrott dated June 9, 1990 and recorded in Book 65 Page 281 of the Newbury Land Records.

Reference is hereby made to the above mentioned deeds and to deeds referred to therein for a more particular description of the land and premises herein conveyed."

The lands and premises herein conveyed are currently enrolled in the Use Value Appraisal Forestry Management Plan as presently on file with the State of Vermont Office of Property Valuation and Review and in the Newbury Town Clerk's office. Reference is made to a Forest Land Use Value Appraisal application dated April 15, 1999 and recorded at Book 114, Page 337 of the Newbury Land Records.

TO HAVE AND TO HOLD said granted premises, with all the privileges and appurtenances thereof, to the said Grantee, Margot Elenah Newman, and her heirs and assigns, to their own use and behoof forever; AND WE, the said Grantors, John Cunningham and Shelley Cunningham, husband and wife, for ourselves and our heirs, executors and administrators, do covenant with the said Grantee, Margot Elenah Newman, and her heirs and assigns, that until the ensealing of these presents, we are the sole owners of the premises, and have good right and title to convey the same in manner aforesaid, that they are free from every encumbrance; except as set forth above.

AND WE hereby engage to WARRANT AND DEFEND the same against all lawful claims whatever, except as set forth above.

IN WITNESS WHEREOF we hereunto set our hands and seals this Jikh day

of February, 2019.

Joh unningham (un Shelle Conningham

STATE OF FLORIDA ) ) CHARLOTTE COUNTY, SS. ) At Punta Gorda, Florida this day of February, 2019 John Cunningham and Shelley Cunningham personally appeared and they each acknowledged the foregoing instrument, by them sealed and subscribed to be their free act and deed.

Seal

Before me My Commission Expires:

HEATHER MARQUES MY COMMISSION # GG023700 EXPIRES August 23, 2020 **PROPERTY DISCLOSURE - LAND ONLY** 



TO BE COMPLETED BY SELLER

1.	SE	LLER: Marg	ot Newma	an								
2.	PF	OPERTY LO	CATION: 3	9.5 +/- ad	cres off	Forest Tra	ail, Newbury, V	T 05051	L			-
3.	Th pro SE SE	e following an apared to ass LLER, or any	iswers and ist prospect real estate orize the L	explanati tive BUY broker o isting Bro	ons are ERS in e r salespe ker in th	true and co evaluating erson repre	mplete to the be SELLER'S prope senting SELLER	st of SE rty. Thi , and is	LLER'S know s disclosure not a substitu	is not a war ite for any in	statement has bee ranty of any kind b spection by BUYEF to other real estat	R.
4.	IF		INFORMAT	ION IN TH	IS PROP	PERTY DIS	CLOSURE FORM				AS APPROPRIATE	
5.	<u>W.</u> a.	TYPE OF S	YSTEM	None	question Public	ns regardle Private	ss of type of wate	Unkno	) wwn			
	b.	INSTALLAT	ION: Locat	ion: Top of	Hill near l	nouse site	n	stalled B	y: Unknown			
		Date of Insta					source of your in	formatio	n?N/A			
	c.		nber of Per									
	a.						e household?		No	10-0	the second second	
	d.	systems?	IONS: Are	e you awa	are of o	r have you	experienced a	ny malfi	inctions with	the (public,	/private/other) wate	er.
			Oyes	DNo.		N/A	Qua	atitye	<b>D</b> Yes	DNo.	☑ Unknown	
			TYes	No		Unknown	200	nuy.	100	-110	CHARLENT	
			y question,	please ex			below or with att	achment				
	e.						Yes No		of most rece	ent test		
							s below or with a				E E	
								tisfactor	y or satisfacto	ory with notat	tions? □Yes 2No	
		IF YES, are What steps v					0					
	f.	COMMENTS	S: All detai	ls about th	ie well a	e unknow	n. Was on the pr	operty w	hen seller pu	rchased it ar	nd	
	1	never used of	· · · · · · · · · · · · · · · · · · ·				1	1 )				
6.	SE	WAGE DISPO			100	1.2.7		10.00	10 C 1			
	a.	TYPE OF SY	YSTEM:	Public:	<b>Q</b> Yes	DNo (	Community/Share	ed: 🗖	Yes DNo			
			Ves 1	<b>N</b> o		Unknown		Yes	No			
		None:	Yes	No			sign Plan in Pro	cess?	Yes	No No		
	6	IF PUBLIC C	DOMM	INITVICI		Septic De	sign Available?		QYes	DNo		
	b.					as line or	other malfunctio	s? □				
		What steps v					and manaliand					
	c.	IF PRIVATE			_		-	140	A			1
		TANK:		otic Tank	Hold	ing Tank	Cesspool	Dur	nknown 📭	Other		
		Tank Size	500	Cal		0.0-1		Dot	Parts.			
		Tank Size	Cor		□1,000 □Meta				ner			
		Location:		ioro to	- Micto		Location U			nstallation:		
		Date of Last				Nam	e of Company S			ingranding		
		Have you ex	perienced	any malfu	nctions?	QYe	s 🗖 No Con	ments:				
	d.	and the second sec		s 🖬 No	Othe	5181						
		IF YES: Date of insta	Size	and the Real Alex		Loca	ation:	talled By			Unknown	
		Have you ex	COMPANY AND A REAL PROPERTY OF	berrard a service of and	nctions?	Yes		talled by				_
		Comments:	periended	any mana	nouono.	<b>H</b> 100						
	ė.		LOCATED	ON "DEV	ELOPE	WATERF	RONT"			Yes 1	No Unknown	
		IF YES, has			een done	?	Yes	No	Unknown			
		SOURCE OF		ATION:								
		COMMENTS	j.		_							_
is.	ELL	ER(S) INITIALS	1 111	7	1				BUYER(S) IN	TIALS	1	-
			09/21/23						Do LEN(D) IN	- 10.00	2 <b>-</b>	
			12:39 PM MDT dotloop verified			F	AGE 1 OF 3					

PAGE 1 OF 3

# **PROPERTY DISCLOSURE - LAND ONLY**

# TO BE COMPLETED BY SELLER



**PROPERTY LOCATION:** 39.5 +/- acres off Forest Trail, Newbury, VT 05051

7.	HAZARDOUS MATERIAL UNDERGROUND STORAGE TANKS - Current or previously existing: Are you aware of any past or present underground storage tanks on your property? DYES DNO DY UNKNOWN IF YES: Are tanks currently in use? DYES DNO IF NO; How long have tank(s) been out of service?
	What materials are, or were, stored in the tank(s)?
	Age of tank(s): Owner of tank(s)
	Location:
	Are you aware of any problems, such as leakage, etc.? Yes No Comments: Are tanks registered with the Department of Environmental Services (D.E.S.)? YES NO UNKNOWN If tanks are no longer in use, have tanks been abandoned according to D.E.S.? YES NO UNKNOWN Comments:
8.	GENERAL INFORMATION a. Is this property subject to Association fees? DYES DNO DUNKNOWN If YES, Explain: If YES, what is your source of information?
	b. Is this property located in a Federally Designated Flood Zone?
	c. Are you aware of any liens, encroachments, easements, rights-of-way, leases, restrictive covenants, special assessments, right of first refusal, life estates, betterment fees or attachments on the property? YES INO UNKNOWN If YES, Explain: Current Use
	d. What is your source of information?State
	<ul> <li>Are you aware of any landfills, hazardous materials or any other factors, such as soil, flooding, drainage or any unusual factors?</li> <li>YES ØNO DUNKNOWN</li> <li>If YES, Explain:</li> </ul>
	f. Are you receiving a tax exemption or reduction for this property for any reason including but not limited to current use, land conservation, etc.? YES NO UNKNOWN IF YES, Explain:Current Use
	g. How is the property zoned? CD10 Source: Zoning Map
	h. Has the property been surveyed? VES NO UNKNOWN If YES, is the survey available? YES NO
	i. Has the soil been tested?
	j. Has a percolation test been done? YES NO WUNKNOWN If YES, are the results available? YES NO
	k. Has a test pit been done? QYES NO WUNKNOWN If YES, are the results available? YES NO
	I. Have you subdivided the property?
	m. Are there any local permits?
	n. Are there attachments explaining any of the above?
	o. Septic/Design plan available?
	p. Methamphetamine Production: Do you have knowledge of methamphetamine production ever occurring on the property?
9.	NOTE TO PURCHASER(S): PRIOR TO SETTLEMENT YOU SHOULD EXERCISE WHATEVER DUE DILIGENCE YOU DEEM NECESSARY WITH RESPECT TO ADJACENT PARCELS IN ACCORDANCE WITH THE TERMS AND CONDITIONS AS MAY BE CONTAINED IN PURCHASE AND SALES AGREEMENT.
	Property has an old plow truck and an old camper located on it. Seller has no information and they were on the property when purchased. There are logs that were to be used for building on top of the property that will stay.
	09/21/23       12:39 PM MDT       dotbop verified

### **PROPERTY DISCLOSURE - LAND ONLY**

#### TO BE COMPLETED BY SELLER



SELLER(S) MAY BE RESPONSIBLE AND LIABLE FOR ANY FAILURE TO PROVIDE KNOWN INFORMATION TO BUYER(S).

#### ACKNOWLEDGEMENTS:

SELLER ACKNOWLEDGES THAT HE/SHE HAS PROVIDED THE ABOVE INFORMATION AND THAT SUCH INFORMATION IS ACCURATE, TRUE AND COMPLETE TO THE BEST OF HIS/HER KNOWLEDGE. SELLER AUTHORIZES THE LISTING BROKER TO DISCLOSE THE INFORMATION CONTAINED HEREIN TO OTHER BROKERS AND PROSPECTIVE PURCHASERS.

Margot Newman	dotloop verified 09/21/23 12:39 PM MDT JDVJ-P9NX-0BGA-QR6X			
SELLER	DATE	SELLER	DATE	

BUYER ACKNOWLEDGES RECEIPT OF THIS PROPERTY DISCLOSURE RIDER AND HEREBY UNDERSTANDS THE PRECEDING INFORMATION WAS PROVIDED BY SELLER AND IS NOT GUARANTEED BY BROKER/AGENT. THIS DISCLOSURE STATEMENT IS NOT A REPRESENTATION, WARRANTY OR GUARANTY AS TO THE CONDITION OF THE PROPERTY BY EITHER SELLER OR BROKER. BUYER IS ENCOURAGED TO UNDERTAKE HIS/HER OWN INSPECTIONS AND INVESTIGATIONS VIA LEGAL COUNSEL, HOME, STRUCTURAL OR OTHER PROFESSIONAL AND QUALIFIED ADVISORS AND TO INDEPENDENTLY VERIFY INFORMATION DIRECTLY WITH THE TOWN OR MUNICIPALITY.

BUYER	DATE		DATE
DOTER	DATE	BOTER	BATE